DPQC Daily Check of AATSR Data

19-Oct-06




Move Daily Maps

| | Previous Instrument Operational Events |
|-----------|--|
| 14-Oct-06 | Nothing planned |
| 15-Oct-06 | Nothing planned |
| 16-Oct-06 | Nothing planned |
| 17-Oct-06 | Nothing planned |
| 18-Oct-06 | Nothing planned |

| | Upcoming Instrument Operational Events |
|-----------|--|
| 19-Oct-06 | Nothing planned |
| 20-Oct-06 | Nothing planned |
| 21-Oct-06 | Nothing planned |
| 22-Oct-06 | |
| 23-Oct-06 | Nothing planned |

Daily Gantt Chart

Update



Meteo Products

Data acquisition date: 19-Oct-06 Inspection date: 20-Oct-06 14 Nominal

Comments None

Browse Products

Data acquisition date: 19-Oct-06 Inspection date: 20-Oct-06

DDS

Orbit 24245 unavailable

FLAG

Instrument Health

List of all QA orbit summary files deposited on: 19-Oct-06

| Daily status from the RAL EDS web-site on: | | 19-Oct-06 | |
|--|---------|-----------|--|
| Current Instrument Status: | Nominal | | |
| | | | |
| Envisat Platform Status: | Nominal | | |

| Orbit # | Acquired | Comments |
|---------|-----------|-------------|
| 24226 | 18-Oct-06 | High Jitter |
| 24227 | 18-Oct-06 | High Jitter |
| 24228 | 18-Oct-06 | High Jitter |
| 24229 | 18-Oct-06 | High Jitter |
| 24230 | 18-Oct-06 | High Jitter |
| 24231 | 18-Oct-06 | High Jitter |
| 24236 | 19-Oct-06 | High Jitter |
| 24237 | 19-Oct-06 | High Jitter |
| 24238 | 19-Oct-06 | High Jitter |
| 24239 | 19-Oct-06 | High Jitter |

Out of date by:


17 days

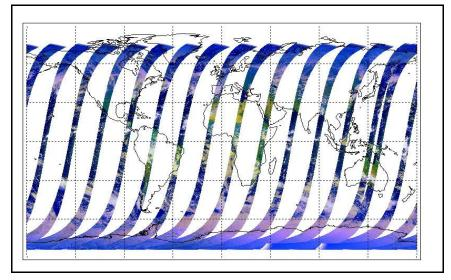
| Weekly | Latest version of the weekly RAL report on: | 19-Oct-06 |
|-----------------------------|---|-----------|
| Status is checked daily. If | | |

| Report Date | 02-Oct-06 |
|-------------|-----------------------|
| Anomalies | Jitter still above no |
| | |
| | |
| | |

FLAG FLAG FLAG FLAG FLAG FLAG FLAG

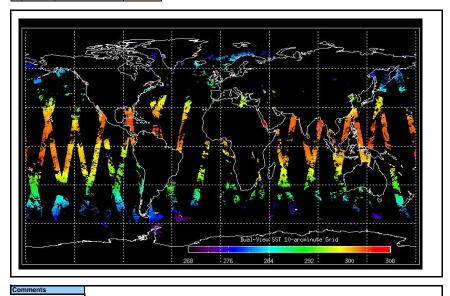






Meteo Map

Map of meteo products for: 19-Oct-06



NB: METEO products are downloaded early morning, while their existance on the server is checked late morning which may explain inconsistences between the above METEO map and the number of stated products