



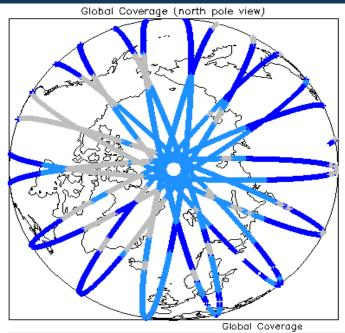
1. Overview

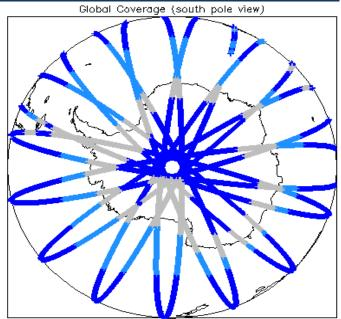
Report Production Date:	06-Feb-2013
Data Used:	OFFLINE L1B and L2 Science Data

Check	Status	
Server check: science-pds.cryosat.esa.int	Nominal	
Server check: calval-pds.cryosat.esa.int	Nominal	
Product Software Check	Nominal	
Product Format Check	Nominal	
Product Header Analysis	Nominal	
Auxiliary Data File Usage	Nominal	
Auxiliary Correction Check	See Section 4.4 and 5.4	
Measurement Data Set Check	See Section 4.5 and 5.5	

Mission / Instrument News				
14-Nov-2012	None			
15-Nov-2012	None			
16-Nov-2012	Nothing planned			

2. Global Coverage

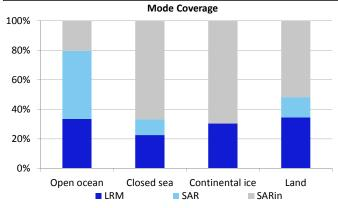


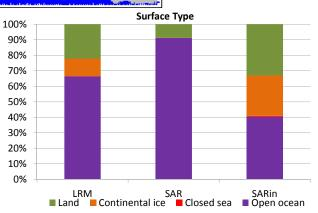


GROUNT COVER AND A COVER AND A

LRM	66.10
SAR	20.31
SIN	13.41

Mode Coverage(%)





3. Instrument Configuration

The SIRAL instrument configuration for the day of acquisition is provided below.

SIRAL instrument(s) in use:	SIRAL - A		
Star Tracker(s) in use:	Star Tracker 1		

4. Level 1B Data Quality Check

4.1 L1 Product Format Check

Each product, retrieved and unpacked from the science server, is checked to ensure it consists of both an XML header file (.HDR) and a product file (.DBL).

Number of products with errors:

4.2 L1B Product Header Analysis

For all products, a series of pre-defined checks are carried out on the MPH and SPH in order to identify any inconsistencies and/or errors raised by the ground-segment processing chain.

Number of products with errors:

4.3 L1B Auxilary Data File Usage Check

Each product is checked for missing Data Set Descriptors wrt a pre-determined baseline and also to check the validity of Auxiliary Data Files is correct.

Number of products with errors:

4.4 L1B Flagged Auxiliary Correction Error Check

Each product is checked to spot auxiliary corrections flagged by the ground-station processing chain as missing or containing errors

Number of products with errors:

Product	Test Failed
CS_OFFL_SIR_LRM_1B_20121114T235245_20121115T000639_B001	Dynamic atmosphere correction error
CS_OFFL_SIR_LRM_1B_20121115T115949_20121115T121109_B001	Dynamic atmosphere correction error
CS_OFFL_SIR_LRM_1B_20121115T175741_20121115T181506_B001	Dynamic atmosphere correction error
CS_OFFL_SIR_SAR_1B_20121115T055739_20121115T060623_B001	Dynamic atmosphere correction error

4.5 L1B Measurement Confidence Data Check

CryoSat L1B data includes a measurement confidence flag word (field 14) for each measurement record. The bit value of this flag indicates any problems when set.

Number of products with errors:

Product	Test Failed	Description
CS_OFFL_SIR_LRM_1B_20121115T041001_20121115T041105_B001	Attitude corr. miss.	The attitude has not been corrected
CS_OFFL_SIR_LRM_1B_20121115T053143_20121115T053535_B001	Attitude corr. miss.	The attitude has not been corrected
CS_OFFL_SIR_LRM_1B_20121115T215125_20121115T220621_B001	Attitude corr. miss.	The attitude has not been corrected
CS_OFFL_SIR_SAR_1B_20121115T040801_20121115T041001_B001	Attitude corr. miss.	The attitude has not been corrected
CS_OFFL_SIR_SAR_1B_20121115T220622_20121115T220823_B001	Attitude corr. miss.	The attitude has not been corrected
CS OFFL SIR SIN 1B 20121115T053535 20121115T053630 B001	Attitude corr. miss.	The attitude has not been corrected

5. Level 2 Data Quality Check

5.1 L2 Product Format Check

Each product, retrieved and unpacked from the science server, is checked to ensure it consists of both an XML header file (.HDR) and a binary product file (.DBL)

Number of products with errors:

5.2 L2 Product Header Analysis

For all products, a series of pre-defined checks are carried out on the MPH and SPH in order to identify any inconsistencies and/or errors raised by the ground-segment processing chain

Number of products with errors:

5.3 L2 Auxiliary Data File Usage Check

Each product is checked for missing Data Set Descriptors wrt a pre-determined baseline and also to check the validity of Auxiliary Data Files is correct

Number of products with errors:

Product	AUX File	Comment
CS OFFE SIR GOR 2A 201211141225913 201211151003827 B001	CS_OPER_AUX_ORBDOR_20121113T2 15525_20121115T002325_0001	Coverage missing for intervals [2012-11- 15T00:23:25, 2012-11-15T00:38:27]
CS_OFFL_SIR_GDR_2A_20121115T234736_20121116T012650_B001	CS_OPER_AUX_ORBDOR_20121114T2 15525_20121116T002325_0001	Coverage missing for intervals [2012-11- 16T00:23:25, 2012-11-16T01:26:50]

5.4 L2 Flagged Auxiliary Correction Error Check

Each product is checked to spot auxiliary corrections flagged by the ground-station processing chain as missing or containing errors

Number of products with errors:

Product	Test Failed
CS_OFFL_SIR_LRM_220121114T235245_20121115T000639_B001	Dynamic atmosphere correction error
CS_OFFL_SIR_LRM_220121115T115949_20121115T121109_B001	Dynamic atmosphere correction error
CS_OFFL_SIR_LRM_220121115T175741_20121115T181506_B001	Dynamic atmosphere correction error
CS_OFFL_SIR_SAR_2A_20121115T055740_20121115T060623_B001	Dynamic atmosphere correction error

5.5 L2 Measurement Quality Flag Check

CryoSat L2 data includes a quality flag word (field 43) for each 20-Hz measurement record. The bit value of this flag is an assessment of the measurement quality by the ground-segment processing chains

Presently, there are several common data Quality Flag errors raised by the Level 2 products which are either expected due to changes made to the IPF processor in Baseline B or else are due to known issues with the data processors. The investigation of the known issues are on-going and are due to be resolved with the next update of the Level 2 processors. All common known issues are summarised in the list below, followed by a table highlighting any additional issues which may arise from this test.

Freeboard Error: This Quality Flag is correctly set in all products as this parameter is currently not provided in the L2 products and the Freeboard value is presently set to the default value of -9999.

SARin x-track angle error: Currently there is an on-going investigation into the high number of errors from the 'SARIn x-track Error' Quality Flag over Antarctica.

Height error and Backscatter error: It has been noted that the number of errors arising from the 'Backscatter Error' and 'Height Error' Quality Flag is much higher than expected over land areas and this is currently part of an on-going investigation by expert teams.

Number of products with errors:

- 1

Product	Test Failed	Description		
CS_OFFL_SIR_SAR_2A_20121115T221752_20121115T221916_B001	Peakiness error	There is an error in the peakiness derivation		
6. QCC Check				

The QCC is a CryoSat facility that performs a primary survey of data products immediately after production by the PDS and LTA processing facilities. A list of the tests which raised errors or warnings is provided below.

Nb. There is currently a discrepancy between the number of QCC reports and the number of products reported. This is a known issue and investigation is on-going.

Product type	Nb. Products	Nb. QCC Reports	Nb. Valid	Nb. Warnings	Nb. Errors
SIR_GDR_2A	16	17	0	17	0
SIR_LRM_1B	148	147	140	7	0
SIR_LRM_2	147	146	0	146	0
SIR_SAR_1B	126	127	0	127	0
SIR_SAR_2A	95	95	4	91	0
SIR_SIN_1B	96	96	0	96	0
SIR_SIN_2	96	96	0	96	0

6.1 QCC Errors

Number of products with QCC errors:

0

3

6.2 Missing QCC Reports

Number of products with missing QCC reports:

Product name

CS_OFFL_SIR_GDR_2A_20121114T225913_20121115T003827_B001 CS_OFFL_SIR_LRM_1B_20121114T235245_20121115T000639_B001 CS_OFFL_SIR_LRM_2__20121114T235245_20121115T000639_B001