

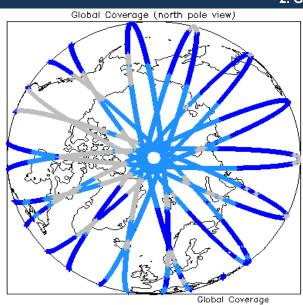
1. Overview

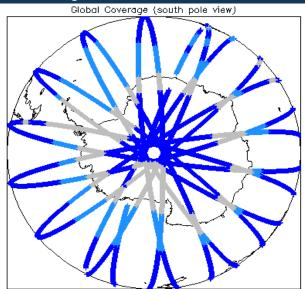
Report Production Date:	21-Jun-2013	
Data Used:	OFFLINE L1B and L2 Science Data	

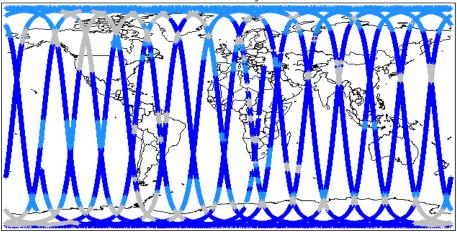
Check	Status		
Server check: science-pds.cryosat.esa.int	Nominal		
Server check: calval-pds.cryosat.esa.int	Nominal		
Product Software Check	Nominal		
Product Format Check	Nominal		
Product Header Analysis	Nominal		
Auxiliary Data File Usage	Nominal		
Auxiliary Correction Check	See Section 4.4 and 5.4		
Measurement Data Set Check	See Section 4.5		

Mission / In:	Mission / Instrument News		
26-Jun-20	12 None		
27-Jun-20	None		
28-Jun-20	Nothing planned		

2. Global Coverage

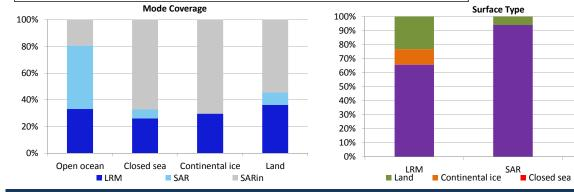






Mode Coverage(%) LRM 66.97 SAR 19.45 SIN 13.43

SARin Open ocean



3. Instrument Configuration

The SIRAL instrument configuration for the day of acquisition is provided below.

SIRAL instrument(s) in use	SIRAL - A	
Star Tracker(s) in use:	Star Tracker 1, 2 & 3	

4. Level 1B Data Quality Check

4.1 L1B Product Format Check

Each product, retrieved and unpacked from the science server, is checked to ensure it consists of both an XML header file (.HDR) and a product file (.DBL).

Number of products with errors:

4.2 L1B Product Header Analysis

For all products, a series of pre-defined checks are carried out on the MPH and SPH in order to identify any inconsistencies and/or errors raised by the ground-segment processing chain.

Number of products with errors:

.

4.3 L1B Auxilary Data File Usage Check

Each product is checked for missing Data Set Descriptors wrt a pre-determined baseline and also to check the validity of Auxiliary Data Files is correct.

Number of products with errors:

0

4.4 L1B Flagged Auxiliary Correction Error Check

Each product is checked to spot auxiliary corrections flagged by the ground-station processing chain as missing or containing errors

Number of products with errors:

2

Product	Test Failed
CS_OFFL_SIR_LRM_1B_20120627T055829_20120627T061907_B001	Dynamic atmosphere correction error
CS_OFFL_SIR_LRM_1B_20120627T115337_20120627T120358_B001	Dynamic atmosphere correction error
CS_OFFL_SIR_SAR_1B_20120627T175708_20120627T180401_B001	Dynamic atmosphere correction error

4.5 L1B Measurement Confidence Data Check

CryoSat L1B data includes a measurement confidence flag word (field 14) for each measurement record. The bit value of this flag indicates any problems when set.

Number of products with errors:

2

Product	Test Failed	Description
CS_OFFL_SIR_LRM_1B_20120627T123206_20120627T123539_B001	Attitude correction missing	The attitude has not been corrected
CS_OFFL_SIR_SIN_1B_20120627T123539_20120627T123644_B001	Attitude correction missing	The attitude has not been corrected

5. Level 2 Data Quality Check

5.1 L1B Product Format Check

Each product, retrieved and unpacked from the science server, is checked to ensure it consists of both an XML header file (.HDR) and a product file (.DBL).

Number of products with errors:

0

5.2 L2 Product Header Analysis

For all products, a series of pre-defined checks are carried out on the MPH and SPH in order to identify any inconsistencies and/or errors raised by the ground-segment processing chain

Number of products with errors:

5.3 L2 Auxiliary Data File Usage Check

Each product is checked for missing Data Set Descriptors wrt a pre-determined baseline and also to check the validity of Auxiliary Data Files is correct

Number of products with errors:

0

5.4 L2 Flagged Auxiliary Correction Error Check

Each product is checked to spot auxiliary corrections flagged by the ground-station processing chain as missing or containing errors

Number of products with errors:

3

Product	Test Failed
CS_OFFL_SIR_LRM_220120627T055829_20120627T061907_B001	Dynamic atmosphere correction error
CS_OFFL_SIR_LRM_220120627T115337_20120627T120358_B001	Dynamic atmosphere correction error
CS_OFFL_SIR_SAR_2A_20120627T175709_20120627T180401_B001	Dynamic atmosphere correction error

5.5 L2 Measurement Quality Flag Check

CryoSat L2 data includes a quality flag word (field 43) for each 20-Hz measurement record. The bit value of this flag is an assessment of the measurement quality by the ground-segment processing chains

Presently, there are several common data Quality Flag errors raised by the Level 2 products which are either expected due to changes made to the IPF processor in Baseline B or else are due to known issues with the data processors. The investigation of the known issues are on-going and are due to be resolved with the next update of the Level 2 processors. All common known issues are summarised in the list below, followed by a table highlighting any additional issues which may arise from this test.

Freeboard Error: This Quality Flag is correctly set in all products as this parameter is currently not provided in the L2 products and the Freeboard value is presently set to the default value of 9999.

SARin x-track angle error: Currently there is an on-going investigation into the high number of errors from the 'SARin x-track Error' Quality Flag over Antarctica.

Height error and Backscatter error: It has been noted that the number of errors arising from the 'Backscatter Error' and 'Height Error' Quality Flag is much higher than expected over land areas and this is currently part of an on-going investigation by expert teams.

Number of products with errors:

6. QCC Check

The QCC is a CryoSat facility that performs a primary survey of data products immediately after production by the PDS and LTA processing facilities. A list of the tests which raised errors or warnings is provided below.

Nb. There is currently a discrepancy between the number of QCC reports and the number of products reported. This is a known issue and investigation is on-going.

Product type	Nb. Products	Nb. QCC Reports	Nb. Valid	Nb. Warnings	Nb. Errors
SIR_GDR_2A	16	14	0	14	0
SIR_LRM_1B	118	117	79	38	0
SIR_LRM_2	118	118	0	118	0
SIR_SAR_1B	94	93	0	93	0
SIR_SAR_2A	94	93	4	89	0
SIR_SIN_1B	99	99	0	99	0
SIR SIN 2	99	99	0	99	0

6.1 QCC Errors

Number of products with QCC errors:

6.2 Missing QCC Reports

Number of products with missing QCC reports:

- 1

0

Product name

CS_OFFL_SIR_LRM_1B_20120627T065254_20120627T070650_B001