







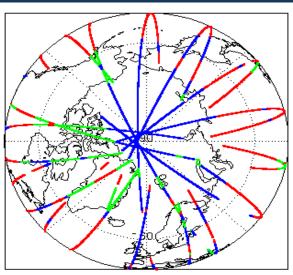
1. Overview

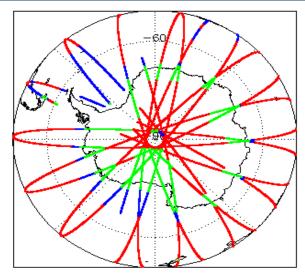
| Report Production: | 25-Feb-2019 | |
|--------------------|--|--|
| Processor Used: | CryoSat Ocean Processor | |
| Data Used: | Near Real Time Ocean Products (NOP) L1B & L2 Science Data | |

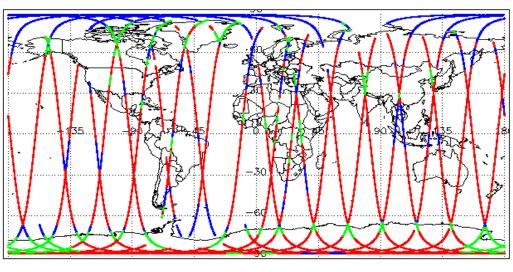
| Check | L1 & L2 |
|--|----------------------|
| Server check: science-pds.cryosat.esa.int | Nominal |
| Server check: calval-pds.cryosat.esa.int | Nominal |
| Product Software Check | Nominal |
| Product Format Check | Nominal |
| Product Header Analysis | Nominal |
| Auxiliary Data File Usage Check | Nominal |
| Auxiliary Correction Error Check | Nominal |
| Measurement Confidence Data Check | See Section 4.5, 4.6 |
| Range, SWH & Backscatter Measurement Check | See Section 5.6, 5.7 |
| Ocean Retracking Quality Check | See Section 5.8 |

| Mission / Instrument News | | |
|---------------------------|-----------------|--|
| 22-Feb-2019 | None | |
| 23-Feb-2019 | None | |
| 24-Feb-2019 | Nothing planned | |

2. Global Coverage









3. Instrument Configuration

The SIRAL instrument configuration for the day of acquisition is provided below.

SIRAL instrument(s) in use: SIRAL - A

4. NOP Level 1B Data Quality Check

4.1 L1B Product Format Check

Each product, retrieved and unpacked from the science server, is checked to ensure it consists of both an XML header file (.HDR) and a binary product file (.DBL).

Number of products with errors:

0

4.2 L1B Product Header Analysis

For all products, a series of pre-defined checks are performed on the MPH and SPH in order to identify any inconsistencies and/or errors raised by the ground-segment processing chain.

4.3 L1B Auxilary Data File Usage Check

Each product is checked for missing Data Set Descriptors with respect to a pre-determined baseline and also to check the validity of Auxiliary Data Files is correct.

Dynamic Atmospheric Correction: The DAC is missing in all products because the auxiliary files required are not available in time for processing. This known and expected behaviour.

Number of products with errors:

4.4 L1B Auxiliary Correction Error Check

CryoSat L1B data includes a correction error flag for each measurement record. The bit value of this flag indicates any problems when set.

Number of products with errors:

4.5 L1B Measurement Confidence Data Check

CryoSat L1B data includes a measurement confidence flag for each measurement record. The bit value of this flag indicates any problems when set.

Attitude Correction Missing: This flag is currently set in error for NOPR products due to a configuration issue. This is being investigated and will be updated in the next SW update.

Number of products with errors:

C

4.6 L1B Waveform Group Data Check

CryoSat L1B data includes a waveform data flag for each measurement record. The bit value of this flag indicates any problems when set.

Loss of Echo Flag: This flag is currently set for products over land, but this is to be expected.

Number of products with errors:

11

| Product | Test Failed | Description |
|---|--------------|--|
| CS_OFFL_SIR_NOPN1B_20190223T031512_20190223T031913_C001 | Loss of Echo | The tracking echo is missing for one or more records |
| CS_OFFL_SIR_NOPN1B_20190223T053200_20190223T053240_C001 | Loss of Echo | The tracking echo is missing for one or more records |
| CS_OFFL_SIR_NOPN1B_20190223T063325_20190223T063544_C001 | Loss of Echo | The tracking echo is missing for one or more records |
| CS_OFFL_SIR_NOPN1B_20190223T112324_20190223T112407_C001 | Loss of Echo | The tracking echo is missing for one or more records |
| CS_OFFL_SIR_NOPN1B_20190223T113630_20190223T113802_C001 | Loss of Echo | The tracking echo is missing for one or more records |
| CS_OFFL_SIR_NOPR1B_20190223T000753_20190223T001112_C001 | Loss of Echo | The tracking echo is missing for one or more records |
| CS_OFFL_SIR_NOPR1B_20190223T050149_20190223T050434_C001 | Loss of Echo | The tracking echo is missing for one or more records |
| CS_OFFL_SIR_NOPR1B_20190223T063857_20190223T064118_C001 | Loss of Echo | The tracking echo is missing for one or more records |
| CS_OFFL_SIR_NOPR1B_20190223T080726_20190223T080823_C001 | Loss of Echo | The tracking echo is missing for one or more records |
| CS_OFFL_SIR_NOPR1B_20190223T125357_20190223T125522_C001 | Loss of Echo | The tracking echo is missing for one or more records |
| CS_OFFL_SIR_NOPR1B_20190223T231011_20190223T231210_C001 | Loss of Echo | The tracking echo is missing for one or more records |

5. NOP Level 2 Data Quality Check

5.1 L2 Product Format Check

Each product, retrieved and unpacked from the science server, is checked to ensure it consists of both an XML header file (.HDR) and a binary product file (.DBL).

Number of products with errors:

0

5.2 L2 Product Header Analysis

For all products, a series of pre-defined checks are performed on the MPH and SPH in order to identify any inconsistencies and/or errors raised by the ground-segment processing chain.

Number of products with errors:

5.3 L2 Auxiliary Data File Usage Check

Each product is checked for missing Data Set Descriptors with respect to a pre-determined baseline and also to check the validity of Auxiliary Data Files is correct.

Number of products with errors:

5.4 L2 Auxiliary Correction Error Check

For all products, the auxiliary corrections within the Geophysical Group are checked for the default error value (32767).

Number of products with errors:

0

5.5 L2 Measurement Confidence Data Check

CryoSat L2 data includes a measurement confidence flag for each 20-Hz measurement record. The bit value of this flag indicates any problems when set.

Number of products with errors: 0

5.6 L2 Range Measurement Check

CryoSat L2 data includes an Ocean and Ice Range Averaging Status flag for each measurement record. The bit value of this flag indicates any problems when set.

Currently, there are two common status flags raised in the Level 2 products which are expected due to surface type. All common flags are summarised in the list below, followed by a table highlighting any additional issues which may arise from this test.

Ocean Range Averaging Status Flag: This flag is currently set for products over land and sea ice, but this is to be expected.

Ice Range Averaging Status Flag: This flag is currently set for products over land, but this is to be expected.

Number of products with errors:

| Product | Test Failed | Description |
|---|-------------------------------|---|
| CS_OFFL_SIR_NOPM_2_20190223T002114_20190223T003833_C001 | Cicean Range Averaging Status | The Ocean Range Averaging Status Flag has been set for one or more records. |
| CS_OFFL_SIR_NOPM_2_20190223T003959_20190223T004511_C001 | | The Ice Range Averaging Status Flag has been set for one or more records. |
| CS_OFFL_SIR_NOPM_2_20190223T005032_20190223T011325_C001 | Ocean Range Averaging Status | The Ocean Range Averaging Status Flag has been set for one or more records. |
| CS_OFFL_SIR_NOPM_2_20190223T011610_20190223T012537_C001 | Ucean Range Averaging Status | The Ocean Range Averaging Status Flag has been set for one or more records. |
| CS_OFFL_SIR_NOPM_2_20190223T013903_20190223T013931_C001 | Cicean Range Averaging Status | The Ocean Range Averaging Status Flag has been set for one or more records. |

| CS_OFFL_SIR_NOPM_2_20190223T015603_20190223T021736_C001 | Ocean Range Averaging Status | The Ocean Range Averaging Status Flag has been set for one or more |
|--|--|---|
| CS_OFFL_SIR_NOPM_2_20190223T022149_20190223T022413_C001 | | records. The Ice Range Averaging Status Flag has been set for one or more |
| CS_OFFL_SIR_NOPM_2_201902231022149_201902231022413_C001 CS_OFFL_SIR_NOPM_2_20190223102201902231030143_C001 | Ice Range Averaging Status Ocean Range Averaging Status | records. The Ocean Range Averaging Status Flag has been set for one or more |
| CS_OFFL_SIR_NOPM_2_20190223T031959_20190223T03099_C001 | Ocean Range Averaging Status | records. The Ocean Range Averaging Status Flag has been set for one or more |
| CS_OFFL_SIR_NOPM_2_20190223T033924_20190223T035210_C001 | Ocean Range Averaging Status | records. The Ocean Range Averaging Status Flag has been set for one or more |
| CS_OFFL_SIR_NOPM_2_20190223T040124_20190223T040320_C001 | Ice Range Averaging Status | records. The Ice Range Averaging Status Flag has been set for one or more |
| CS_OFFL_SIR_NOPM_2_20190223T040507_20190223T040824_C001 | Ice Range Averaging Status | records. The Ice Range Averaging Status Flag has been set for one or more |
| CS_OFFL_SIR_NOPM_2_20190223T040953_20190223T040546_C001 | Ocean Range Averaging Status | records. The Ocean Range Averaging Status Flag has been set for one or more |
| CS_OFFL_SIR_NOPM_2_20190223T042749_20190223T043738_C001 | Ocean Range Averaging Status | records. The Ocean Range Averaging Status Flag has been set for one or more |
| CS_OFFL_SIR_NOPM_2_20190223T042749_20190223T050149_C001 | Ocean Range Averaging Status | records. The Ocean Range Averaging Status Flag has been set for one or more |
| CS_OFFL_SIR_NOPM_2_201902231050001_201902231050149_C001 CS_OFFL_SIR_NOPM_2_20190223T050434_20190223T051625_C001 | Ocean Range Averaging Status Ocean Range Averaging Status | records. The Ocean Range Averaging Status Flag has been set for one or more |
| | Ice Range Averaging Status | records. The Ice Range Averaging Status Flag has been set for one or more |
| CS_OFFL_SIR_NOPM_2_20190223T053952_20190223T054242_C001 | | records. The Ice Range Averaging Status Flag has been set for one or more |
| CS_OFFL_SIR_NOPM_2_20190223T054255_20190223T054725_C001 | Ice Range Averaging Status | records. The Ocean Range Averaging Status Flag has been set for one or more |
| CS_OFFL_SIR_NOPM_2_20190223T054921_20190223T060413_C001 | Ocean Range Averaging Status | records. The Ocean Range Averaging Status Flag has been set for one or more |
| CS_OFFL_SIR_NOPM_2_20190223T065114_20190223T071530_C001 | Ocean Range Averaging Status | records. The Ice Range Averaging Status Flag has been set for one or more |
| CS_OFFL_SIR_NOPM_2_20190223T071753_20190223T072628_C001 | Ice Range Averaging Status | records. The Ocean Range Averaging Status Flag has been set for one or more |
| CS_OFFL_SIR_NOPM_2_20190223T072835_20190223T075413_C001 | Ocean Range Averaging Status | records. The Ocean Range Averaging Status Flag has been set for one or more |
| CS_OFFL_SIR_NOPM_2_20190223T082554_20190223T083947_C001 | Ocean Range Averaging Status | records. The Ocean Range Averaging Status Flag has been set for one or more |
| CS_OFFL_SIR_NOPM_2_20190223T084235_20190223T085424_C001 | Ocean Range Averaging Status | records. The Ice Range Averaging Status Flag has been set for one or more |
| CS_OFFL_SIR_NOPM_2_20190223T085720_20190223T085848_C001 | Ice Range Averaging Status | records. The Ocean Range Averaging Status Flag has been set for one or more |
| CS_OFFL_SIR_NOPM_2_20190223T090718_20190223T093750_C001 | Ocean Range Averaging Status | records. The Ocean Range Averaging Status Flag has been set for one or more |
| CS_OFFL_SIR_NOPM_2_20190223T100053_20190223T101619_C001 | Ocean Range Averaging Status | records. The Ocean Range Averaging Status Flag has been set for one or more |
| CS_OFFL_SIR_NOPM_2_20190223T102150_20190223T103329_C001 | Ocean Range Averaging Status | records. The Ice Range Averaging Status Flag has been set for one or more |
| CS_OFFL_SIR_NOPM_2_20190223T103919_20190223T104505_C001 | Ice Range Averaging Status | records. The Ocean Range Averaging Status Flag has been set for one or more |
| CS_OFFL_SIR_NOPM_2_20190223T104623_20190223T105247_C001 | Ocean Range Averaging Status | records. The Ocean Range Averaging Status Flag has been set for one or more |
| CS_OFFL_SIR_NOPM_2_20190223T112408_20190223T112454_C001 | Ocean Range Averaging Status | records. The Ocean Range Averaging Status Flag has been set for one or more |
| CS_OFFL_SIR_NOPM_2_20190223T113803_20190223T121258_C001 | Ocean Range Averaging Status | records. The Ice Range Averaging Status Flag has been set for one or more |
| CS_OFFL_SIR_NOPM_2_20190223T121824_20190223T122336_C001 | Ice Range Averaging Status | records. |
| CS_OFFL_SIR_NOPM_2_20190223T122516_20190223T124448_C001 | Ocean Range Averaging Status | The Ocean Range Averaging Status Flag has been set for one or more records. The Ocean Range Averaging Status Flag has been set for one or more |
| CS_OFFL_SIR_NOPM_2_20190223T131719_20190223T134519_C001 | Ocean Range Averaging Status | records. The Ocean Range Averaging Status Flag has been set for one or more |
| CS_OFFL_SIR_NOPM_2_20190223T134529_20190223T135131_C001 | Ocean Range Averaging Status | records. The Ice Range Averaging Status Flag has been set for one or more |
| CS_OFFL_SIR_NOPM_2_20190223T135634_20190223T135823_C001 | Ice Range Averaging Status | records. |
| CS_OFFL_SIR_NOPM_2_20190223T135830_20190223T140243_C001 | Ice Range Averaging Status | The Ice Range Averaging Status Flag has been set for one or more records. |
| CS_OFFL_SIR_NOPM_2_20190223T145849_20190223T153031_C001 | Ocean Range Averaging Status | The Ocean Range Averaging Status Flag has been set for one or more records. The Ice Range Averaging Status Flag has been set for one or more |
| CS_OFFL_SIR_NOPM_2_20190223T153159_20190223T153722_C001 | Ice Range Averaging Status | records. |
| CS_OFFL_SIR_NOPM_2_20190223T154454_20190223T154509_C001 | Ocean Range Averaging Status | The Ocean Range Averaging Status Flag has been set for one or more records. |
| CS_OFFL_SIR_NOPM_2_20190223T154830_20190223T160056_C001 | Ocean Range Averaging Status | The Ocean Range Averaging Status Flag has been set for one or more records. |
| CS_OFFL_SIR_NOPM_2_20190223T160218_20190223T161454_C001 | Ocean Range Averaging Status | The Ocean Range Averaging Status Flag has been set for one or more records. |
| CS_OFFL_SIR_NOPM_2_20190223T161557_20190223T161907_C001 | Ocean Range Averaging Status | The Ocean Range Averaging Status Flag has been set for one or more records. |
| CS_OFFL_SIR_NOPM_2_20190223T164045_20190223T165153_C001 | Ocean Range Averaging Status | The Ocean Range Averaging Status Flag has been set for one or more records. |
| CS_OFFL_SIR_NOPM_2_20190223T165356_20190223T170930_C001 | Ocean Range Averaging Status | The Ocean Range Averaging Status Flag has been set for one or more records. |
| CS_OFFL_SIR_NOPM_2_20190223T171125_20190223T171620_C001 | Ice Range Averaging Status | The Ice Range Averaging Status Flag has been set for one or more records. |
| CS_OFFL_SIR_NOPM_2_20190223T172504_20190223T172937_C001 | Ocean Range Averaging Status | The Ocean Range Averaging Status Flag has been set for one or more records. |
| CS_OFFL_SIR_NOPM_2_20190223T174244_20190223T175519_C001 | Ocean Range Averaging Status | The Ocean Range Averaging Status Flag has been set for one or more records. |
| CS_OFFL_SIR_NOPM_2_20190223T183307_20190223T184836_C001 | Ocean Range Averaging Status | The Ocean Range Averaging Status Flag has been set for one or more records. |
| CS_OFFL_SIR_NOPM_2_20190223T185100_20190223T185549_C001 | Ice Range Averaging Status | The Ice Range Averaging Status Flag has been set for one or more records. |
| CS_OFFL_SIR_NOPM_2_20190223T190132_20190223T192844_C001 | Ocean Range Averaging Status | The Ocean Range Averaging Status Flag has been set for one or more records. |
| CS_OFFL_SIR_NOPM_2_20190223T200214_20190223T202826_C001 | Ocean Range Averaging Status | The Ocean Range Averaging Status Flag has been set for one or more records. |
| CS_OFFL_SIR_NOPM_2_20190223T203058_20190223T203448_C001 | Ice Range Averaging Status | The Ice Range Averaging Status Flag has been set for one or more records. |
| CS_OFFL_SIR_NOPM_2_20190223T204057_20190223T205306_C001 | Ocean Range Averaging Status | The Ocean Range Averaging Status Flag has been set for one or more records. |
| CS_OFFL_SIR_NOPM_2_20190223T205837_20190223T210831_C001 | Ocean Range Averaging Status | The Ocean Range Averaging Status Flag has been set for one or more records. |
| | | |

| CS_OFFL_SIR_NOPM_2_20190223T213928_20190223T215320_C001 | Ocean Range Averaging Status | The Ocean Range Averaging Status Flag has been set for one or more records. |
|---|------------------------------|---|
| CS_OFFL_SIR_NOPM_2_20190223T215322_20190223T220748_C001 | Ocean Range Averaging Status | The Ocean Range Averaging Status Flag has been set for one or more records. |
| CS_OFFL_SIR_NOPM_2_20190223T220912_20190223T221401_C001 | Ice Range Averaging Status | The Ice Range Averaging Status Flag has been set for one or more records. |
| CS_OFFL_SIR_NOPM_2_20190223T222027_20190223T223221_C001 | Ocean Range Averaging Status | The Ocean Range Averaging Status Flag has been set for one or more records. |
| CS_OFFL_SIR_NOPM_2_20190223T223439_20190223T225534_C001 | Ocean Range Averaging Status | The Ocean Range Averaging Status Flag has been set for one or more records. |
| CS_OFFL_SIR_NOPM_2_20190223T234413_20190223T234721_C001 | Ocean Range Averaging Status | The Ocean Range Averaging Status Flag has been set for one or more records. |
| CS_OFFL_SIR_NOPM_2_20190223T234905_20190223T235430_C001 | Ice Range Averaging Status | The Ice Range Averaging Status Flag has been set for one or more records. |
| CS_OFFL_SIR_NOPN_2_20190223T203503_20190223T203509_C001 | Ice Range Averaging Status | The Ice Range Averaging Status Flag has been set for one or more records. |
| CS_OFFL_SIR_NOPR_2_20190223T063544_20190223T063626_C001 | Ocean Range Averaging Status | The Ocean Range Averaging Status Flag has been set for one or more records. |
| CS_OFFL_SIR_NOPR_2_20190223T072815_20190223T072835_C001 | Ocean Range Averaging Status | The Ocean Range Averaging Status Flag has been set for one or more records. |
| CS_OFFL_SIR_NOPR_2_20190223T162526_20190223T163046_C001 | Ocean Range Averaging Status | The Ocean Range Averaging Status Flag has been set for one or more records. |

5.7 L2 SWH and Backscatter Measurement Check

CryoSat L2 data includes a SWH Averaging Status flag and an Ocean and Ice Backscatter Averaging Status flag for each measurement record. The bit value of this flag indicates any problems when

Currently, there are three common status flags raised in the Level 2 products which are expected due to surface type. All common flags are summarised in the list below, followed by a table highlighting any additional issues which may arise from this test.

SWH Averaging Status Flag: This flag is currently set for products over land and sea ice, but this is to be expected.

Ocean Backscatter Averaging Status Flag: This flag is currently set for products over land and sea ice, but this is to be expected.

Ice Backscatter Averaging Status Flag: This flag is currently set for products over land, but this is to be expected. 70

Number of products with errors:

| Product | Test Failed | Description |
|---|---|---|
| CS_OFFL_SIR_NOPM_2_20190223T002114_20190223T003833_C001 | SWH Averaging Status, Ocean Backscatter Averaging Status | The SWH and Ocean Averaging Status Flags have been set for one or more records. |
| CS_OFFL_SIR_NOPM_2_20190223T003959_20190223T004511_C001 | Ice Backscatter Averaging Status | The Ice Backscatter Averaging Status Flag has been set for one or more records. |
| CS_OFFL_SIR_NOPM_2_20190223T005032_20190223T011325_C001 | SWH Averaging Status, Ocean Backscatter Averaging Status | The SWH and Ocean Averaging Status Flags have been set for one or more records. |
| CS_OFFL_SIR_NOPM_2_20190223T011610_20190223T012537_C001 | SWH Averaging Status, Ocean Backscatter Averaging Status | The SWH and Ocean Averaging Status Flags have been set for one or more records. |
| CS_OFFL_SIR_NOPM_2_20190223T013903_20190223T013931_C001 | SWH Averaging Status, Ocean Backscatter Averaging Status | The SWH and Ocean Averaging Status Flags have been set for one or more records. |
| CS_OFFL_SIR_NOPM_2_20190223T015603_20190223T021736_C001 | SWH Averaging Status, Ocean Backscatter Averaging Status | The SWH and Ocean Averaging Status Flags have been set for one or more records. |
| CS_OFFL_SIR_NOPM_2_20190223T022149_20190223T022413_C001 | Ice Backscatter Averaging Status | The Ice Backscatter Averaging Status Flag has been set for one or more records. |
| CS_OFFL_SIR_NOPM_2_20190223T023029_20190223T030143_C001 | SWH Averaging Status, Ocean Backscatter Averaging Status | The SWH and Ocean Averaging Status Flags have been set for one or more records. |
| CS_OFFL_SIR_NOPM_2_20190223T031959_20190223T033909_C001 | SWH Averaging Status, Ocean Backscatter Averaging Status | The SWH and Ocean Averaging Status Flags have been set for one or more records. |
| CS_OFFL_SIR_NOPM_2_20190223T033924_20190223T035210_C001 | SWH Averaging Status, Ocean Backscatter Averaging Status | The SWH and Ocean Averaging Status Flags have been set for one or more records. |
| CS_OFFL_SIR_NOPM_2_20190223T040124_20190223T040320_C001 | Ice Backscatter Averaging Status | The Ice Backscatter Averaging Status Flag has been set for one or more records. |
| CS_OFFL_SIR_NOPM_2_20190223T040507_20190223T040824_C001 | Ice Backscatter Averaging Status | The Ice Backscatter Averaging Status Flag has been set for one or more records. |
| CS_OFFL_SIR_NOPM_2_20190223T040953_20190223T042546_C001 | SWH Averaging Status, Ocean Backscatter Averaging Status | The SWH and Ocean Averaging Status Flags have been set for one or more records. |
| CS_OFFL_SIR_NOPM_2_20190223T042749_20190223T043738_C001 | SWH Averaging Status, Ocean Backscatter Averaging Status | The SWH and Ocean Averaging Status Flags have been set for one or more records. |
| CS_OFFL_SIR_NOPM_2_20190223T050001_20190223T050149_C001 | SWH Averaging Status, Ocean Backscatter Averaging Status | The SWH and Ocean Averaging Status Flags have been set for one or more records. |
| CS_OFFL_SIR_NOPM_2_20190223T050434_20190223T051625_C001 | SWH Averaging Status, Ocean Backscatter Averaging Status | The SWH and Ocean Averaging Status Flags have been set for one or more records. |
| CS_OFFL_SIR_NOPM_2_20190223T053250_20190223T053349_C001 | SWH Averaging Status, Ocean Backscatter Averaging Status | The SWH and Ocean Averaging Status Flags have been set for one or more records. |
| CS_OFFL_SIR_NOPM_2_20190223T053952_20190223T054242_C001 | Ice Backscatter Averaging Status | The Ice Backscatter Averaging Status Flag has been set for one or more records. |
| CS_OFFL_SIR_NOPM_2_20190223T054255_20190223T054725_C001 | Ice Backscatter Averaging Status | The Ice Backscatter Averaging Status Flag has been set for one or more records. |
| CS_OFFL_SIR_NOPM_2_20190223T054921_20190223T060413_C001 | SWH Averaging Status, Ocean Backscatter Averaging Status | The SWH and Ocean Averaging Status Flags have been set for one or more records. |
| CS_OFFL_SIR_NOPM_2_20190223T065114_20190223T071530_C001 | SWH Averaging Status, Ocean Backscatter Averaging Status | The SWH and Ocean Averaging Status Flags have been set for one or more records. |
| CS_OFFL_SIR_NOPM_2_20190223T071753_20190223T072628_C001 | Ice Backscatter Averaging Status | The Ice Backscatter Averaging Status Flag has been set for one or more records. |
| CS_OFFL_SIR_NOPM_2_20190223T072835_20190223T075413_C001 | SWH Averaging Status, Ocean Backscatter Averaging Status | The SWH and Ocean Averaging Status Flags have been set for one or more records. |
| CS_OFFL_SIR_NOPM_2_20190223T082554_20190223T083947_C001 | SWH Averaging Status, Ocean Backscatter Averaging Status | The SWH and Ocean Averaging Status Flags have been set for one or more records. |
| CS_OFFL_SIR_NOPM_2_20190223T084235_20190223T085424_C001 | SWH Averaging Status, Ocean Backscatter Averaging Status | The SWH and Ocean Averaging Status Flags have been set for one or more records. |
| CS_OFFL_SIR_NOPM_2_20190223T085720_20190223T085848_C001 | Ice Backscatter Averaging Status | The Ice Backscatter Averaging Status Flag has been set for one or more records. |
| CS_OFFL_SIR_NOPM_2_20190223T090718_20190223T093750_C001 | SWH Averaging Status, Ocean Backscatter Averaging Status | The SWH and Ocean Averaging Status Flags have been set for one or more records. |
| CS_OFFL_SIR_NOPM_2_20190223T100053_20190223T101619_C001 | SWH Averaging Status, Ocean Backscatter Averaging Status | The SWH and Ocean Averaging Status Flags have been set for one or more records. |
| CS_OFFL_SIR_NOPM_2_20190223T102150_20190223T103329_C001 | SWH Averaging Status, Ocean Backscatter Averaging Status | The SWH and Ocean Averaging Status Flags have been set for one or more records. |
| CS_OFFL_SIR_NOPM_2_20190223T103919_20190223T104505_C001 | Ice Backscatter Averaging Status | The Ice Backscatter Averaging Status Flag has been set for one or more records. |
| CS_OFFL_SIR_NOPM_2_20190223T104623_20190223T105247_C001 | SWH Averaging Status, Ocean Backscatter Averaging Status | The SWH and Ocean Averaging Status Flags have been set for one or more records. |
| CS_OFFL_SIR_NOPM_2_20190223T112408_20190223T112454_C001 | SWH Averaging Status, Ocean Backscatter Averaging Status | The SWH and Ocean Averaging Status Flags have been set for one or more records. |

| CS_OFFL_SIR_NOPM_2_20190223T113803_20190223T121258_C001 | SWH Averaging Status, Ocean Backscatter Averaging Status | The SWH and Ocean Averaging Status Flags have been set for one or more records. |
|---|---|---|
| CS_OFFL_SIR_NOPM_2_20190223T121824_20190223T122336_C001 | Ice Backscatter Averaging Status | The Ice Backscatter Averaging Status Flag has been set for one or more records. |
| CS_OFFL_SIR_NOPM_2_20190223T122516_20190223T124448_C001 | SWH Averaging Status, Ocean Backscatter Averaging Status | The SWH and Ocean Averaging Status Flags have been set for one or more records. |
| CS_OFFL_SIR_NOPM_2_20190223T131719_20190223T134519_C001 | SWH Averaging Status, Ocean Backscatter Averaging Status | The SWH and Ocean Averaging Status Flags have been set for one or more records. |
| CS_OFFL_SIR_NOPM_2_20190223T134529_20190223T135131_C001 | SWH Averaging Status, Ocean Backscatter Averaging Status | The SWH and Ocean Averaging Status Flags have been set for one or more records. |
| CS_OFFL_SIR_NOPM_2_20190223T135634_20190223T135823_C001 | Ice Backscatter Averaging Status | The Ice Backscatter Averaging Status Flag has been set for one or more records. |
| CS_OFFL_SIR_NOPM_2_20190223T135830_20190223T140243_C001 | Ice Backscatter Averaging Status | The Ice Backscatter Averaging Status Flag has been set for one or more records. |
| CS_OFFL_SIR_NOPM_2_20190223T145849_20190223T153031_C001 | SWH Averaging Status, Ocean Backscatter Averaging Status | The SWH and Ocean Averaging Status Flags have been set for one or more records. |
| CS_OFFL_SIR_NOPM_2_20190223T153159_20190223T153722_C001 | Ice Backscatter Averaging Status | The Ice Backscatter Averaging Status Flag has been set for one or more records. |
| CS_OFFL_SIR_NOPM_2_20190223T154454_20190223T154509_C001 | SWH Averaging Status, Ocean Backscatter Averaging Status | The SWH and Ocean Averaging Status Flags have been set for one or more records. |
| CS_OFFL_SIR_NOPM_2_20190223T154830_20190223T160056_C001 | SWH Averaging Status, Ocean Backscatter Averaging Status | The SWH and Ocean Averaging Status Flags have been set for one or more records. |
| CS_OFFL_SIR_NOPM_2_20190223T160218_20190223T161454_C001 | SWH Averaging Status, Ocean Backscatter Averaging Status | The SWH and Ocean Averaging Status Flags have been set for one or more records. |
| CS_OFFL_SIR_NOPM_2_20190223T161557_20190223T161907_C001 | SWH Averaging Status, Ocean Backscatter Averaging Status | The SWH and Ocean Averaging Status Flags have been set for one or more records. |
| CS_OFFL_SIR_NOPM_2_20190223T164045_20190223T165153_C001 | SWH Averaging Status, Ocean Backscatter Averaging Status | The SWH and Ocean Averaging Status Flags have been set for one or more records. |
| CS_OFFL_SIR_NOPM_2_20190223T165356_20190223T170930_C001 | SWH Averaging Status, Ocean Backscatter Averaging Status | The SWH and Ocean Averaging Status Flags have been set for one or more records. |
| CS_OFFL_SIR_NOPM_2_20190223T171125_20190223T171620_C001 | Ice Backscatter Averaging Status | The Ice Backscatter Averaging Status Flag has been set for one or more records. |
| CS_OFFL_SIR_NOPM_2_20190223T171639_20190223T171650_C001 | Ice Backscatter Averaging Status | The Ice Backscatter Averaging Status Flag has been set for one or more records. |
| CS_OFFL_SIR_NOPM_2_20190223T172504_20190223T172937_C001 | SWH Averaging Status, Ocean Backscatter Averaging Status | The SWH and Ocean Averaging Status Flags have been set for one or more records. |
| CS_OFFL_SIR_NOPM_2_20190223T174244_20190223T175519_C001 | SWH Averaging Status, Ocean Backscatter Averaging Status | The SWH and Ocean Averaging Status Flags have been set for one or more records. |
| CS_OFFL_SIR_NOPM_2_20190223T183307_20190223T184836_C001 | SWH Averaging Status, Ocean Backscatter Averaging Status | The SWH and Ocean Averaging Status Flags have been set for one or more records. |
| CS_OFFL_SIR_NOPM_2_20190223T185100_20190223T185549_C001 | Ice Backscatter Averaging Status | The Ice Backscatter Averaging Status Flag has been set for one or more records. |
| CS_OFFL_SIR_NOPM_2_20190223T190132_20190223T192844_C001 | SWH Averaging Status, Ocean Backscatter Averaging Status | The SWH and Ocean Averaging Status Flags have been set for one or more records. |
| CS_OFFL_SIR_NOPM_2_20190223T200214_20190223T202826_C001 | SWH Averaging Status, Ocean Backscatter Averaging Status | The SWH and Ocean Averaging Status Flags have been set for one or more records. |
| CS_OFFL_SIR_NOPM_2_20190223T203058_20190223T203448_C001 | Ice Backscatter Averaging Status | The Ice Backscatter Averaging Status Flag has been set for one or more records. |
| CS_OFFL_SIR_NOPM_2_20190223T203509_20190223T203834_C001 | Ice Backscatter Averaging Status | The Ice Backscatter Averaging Status Flag has been set for one or more records. |
| CS_OFFL_SIR_NOPM_2_20190223T204057_20190223T205306_C001 | SWH Averaging Status, Ocean Backscatter Averaging Status | The SWH and Ocean Averaging Status Flags have been set for one or more records. |
| CS_OFFL_SIR_NOPM_2_20190223T205837_20190223T210831_C001 | SWH Averaging Status, Ocean Backscatter Averaging Status | The SWH and Ocean Averaging Status Flags have been set for one or more records. |
| CS_OFFL_SIR_NOPM_2_20190223T213928_20190223T215320_C001 | SWH Averaging Status, Ocean Backscatter Averaging Status | The SWH and Ocean Averaging Status Flags have been set for one or more records. |
| CS_OFFL_SIR_NOPM_2_20190223T215322_20190223T220748_C001 | SWH Averaging Status, Ocean Backscatter Averaging Status | The SWH and Ocean Averaging Status Flags have been set for one or more records. |
| CS_OFFL_SIR_NOPM_2_20190223T220912_20190223T221401_C001 | Ice Backscatter Averaging Status | The Ice Backscatter Averaging Status Flag has been set for one or more records. |
| CS_OFFL_SIR_NOPM_2_20190223T222027_20190223T223221_C001 | SWH Averaging Status, Ocean Backscatter Averaging Status | The SWH and Ocean Averaging Status Flags have been set for one or more records. |
| CS_OFFL_SIR_NOPM_2_20190223T223439_20190223T225534_C001 | SWH Averaging Status, Ocean Backscatter Averaging Status | The SWH and Ocean Averaging Status Flags have been set for one or more records. |
| CS_OFFL_SIR_NOPM_2_20190223T234032_20190223T234214_C001 | SWH Averaging Status, Ocean Backscatter Averaging Status | The SWH and Ocean Averaging Status Flags have been set for one or more records. |
| CS_OFFL_SIR_NOPM_2_20190223T234905_20190223T235430_C001 | Ice Backscatter Averaging Status | The Ice Backscatter Averaging Status Flag has been set for one or more records. |
| CS_OFFL_SIR_NOPN_2_20190223T203503_20190223T203509_C001 | Ice Backscatter Averaging Status | The Ice Backscatter Averaging Status Flag has been set for one or more records. |
| CS_OFFL_SIR_NOPR_2_20190223T063544_20190223T063626_C001 | SWH Averaging Status, Ocean Backscatter Averaging Status | The SWH and Ocean Averaging Status Flags have been set for one or more records. |
| CS_OFFL_SIR_NOPR_2_20190223T072815_20190223T072835_C001 | SWH Averaging Status, Ocean Backscatter Averaging Status | The SWH and Ocean Averaging Status Flags have been set for one or more records. |
| CS_OFFL_SIR_NOPR_2_20190223T162526_20190223T163046_C001 | SWH Averaging Status, Ocean Backscatter Averaging Status | The SWH and Ocean Averaging Status Flags have been set for one or more records. |

5.8 L2 Ocean Retracking Quality Check

CryoSat L2 data includes an ocean retracking quality flag for each 20-Hz measurement record. The bit value of this flag indicates any problems when set.

Ocean Retracking Quality Flag: This flag is currently set for products over land and sea ice, but this is to be expected. The number of products with this error flag set is given below.