



1. Overview

Report Production:	07-Jan-2019		
Processor Used:	CryoSat Ocean Processor		
Data Used:	Near Real Time Ocean Products (NOP) L1B & L2 Science Data		

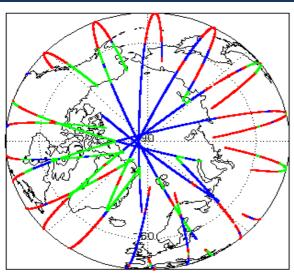
Check	L1 & L2
Server check: science-pds.cryosat.esa.int	Nominal
Server check: calval-pds.cryosat.esa.int	Nominal
Product Software Check	Nominal
Product Format Check	Nominal
Product Header Analysis	See Section 5.2
Auxiliary Data File Usage Check	Nominal
Auxiliary Correction Error Check	Nominal
Measurement Confidence Data Check	See Section 4.5, 4.6
Range, SWH & Backscatter Measurement Check	See Section 5.6, 5.7
Ocean Retracking Quality Check	See Section 5.8

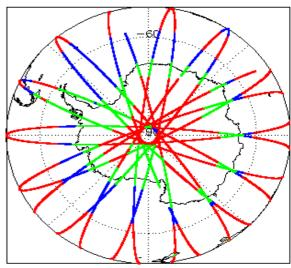
Mission / Instru	ment News
30-Dec-2018	None

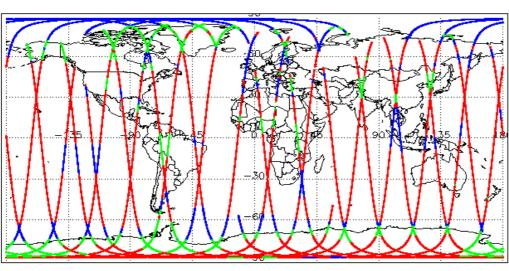
30-060-2010	INOLIG
31-Dec-2018	None


01-Jan-2019 Nothing planned

2. Global Coverage









3. Instrument Configuration

The SIRAL instrument configuration for the day of acquisition is provided below.

SIRAL instrument(s) in use: SIRAL - A

4. NOP Level 1B Data Quality Check

4.1 L1B Product Format Check

Each product, retrieved and unpacked from the science server, is checked to ensure it consists of both an XML header file (.HDR) and a binary product file (.DBL).

Number of products with errors:

0

4.2 L1B Product Header Analysis

For all products, a series of pre-defined checks are performed on the MPH and SPH in order to identify any inconsistencies and/or errors raised by the ground-segment processing chain.

4.3 L1B Auxilary Data File Usage Check

Each product is checked for missing Data Set Descriptors with respect to a pre-determined baseline and also to check the validity of Auxiliary Data Files is correct.

Number of products with errors:

4.4 L1B Auxiliary Correction Error Check

CryoSat L1B data includes a correction error flag for each measurement record. The bit value of this flag indicates any problems when set.

Number of products with errors:

4.5 L1B Measurement Confidence Data Check

CryoSat L1B data includes a measurement confidence flag for each measurement record. The bit value of this flag indicates any problems when set.

Attitude Correction Missing: This flag is currently set in error for NOPR products due to a configuration issue. This is being investigated and will be updated in the next SW update.

Number of products with errors:

Λ

4.6 L1B Waveform Group Data Check

CryoSat L1B data includes a waveform data flag for each measurement record. The bit value of this flag indicates any problems when set.

Loss of Echo Flag: This flag is currently set for products over land, but this is to be expected.

Number of products with errors:

15

Product	Test Failed	Description
CS_OFFL_SIR_NOPM1B_20181231T074808_20181231T080135_C001	Loss of Echo	The tracking echo is missing for one or more records
CS_OFFL_SIR_NOPN1B_20181231T060019_20181231T060430_C001	Loss of Echo	The tracking echo is missing for one or more records
CS_OFFL_SIR_NOPN1B_20181231T081857_20181231T082454_C001	Loss of Echo	The tracking echo is missing for one or more records
CS_OFFL_SIR_NOPN1B_20181231T091833_20181231T092054_C001	Loss of Echo	The tracking echo is missing for one or more records
CS_OFFL_SIR_NOPN1B_20181231T140825_20181231T140913_C001	Loss of Echo	The tracking echo is missing for one or more records
CS_OFFL_SIR_NOPN1B_20181231T141053_20181231T141151_C001	Loss of Echo	The tracking echo is missing for one or more records
CS_OFFL_SIR_NOPN1B_20181231T190445_20181231T190845_C001	Loss of Echo	The tracking echo is missing for one or more records
CS_OFFL_SIR_NOPN1B_20181231T190908_20181231T191035_C001	Loss of Echo	The tracking echo is missing for one or more records
CS_OFFL_SIR_NOPN1B_20181231T204507_20181231T204926_C001	Loss of Echo	The tracking echo is missing for one or more records
CS_OFFL_SIR_NOPR1B_20181231T122817_20181231T123032_C001	Loss of Echo	The tracking echo is missing for one or more records
CS_OFFL_SIR_NOPR1B_20181231T131711_20181231T132037_C001	Loss of Echo	The tracking echo is missing for one or more records
CS_OFFL_SIR_NOPR1B_20181231T135816_20181231T135913_C001	Loss of Echo	The tracking echo is missing for one or more records
CS_OFFL_SIR_NOPR1B_20181231T173124_20181231T173851_C001	Loss of Echo	The tracking echo is missing for one or more records
CS_OFFL_SIR_NOPR1B_20181231T200559_20181231T200614_C001	Loss of Echo	The tracking echo is missing for one or more records
CS_OFFL_SIR_NOPR1B_20181231T204150_20181231T204411_C001	Loss of Echo	The tracking echo is missing for one or more records

5. NOP Level 2 Data Quality Check

5.1 L2 Product Format Check

Each product, retrieved and unpacked from the science server, is checked to ensure it consists of both an XML header file (.HDR) and a binary product file (.DBL).

Number of products with errors:

0

5.2 L2 Product Header Analysis

For all products, a series of pre-defined checks are performed on the MPH and SPH in order to identify any inconsistencies and/or errors raised by the ground-segment processing chain.

Number of products with errors:

5.3 L2 Auxiliary Data File Usage Check

Each product is checked for missing Data Set Descriptors with respect to a pre-determined baseline and also to check the validity of Auxiliary Data Files is correct.

Number of products with errors:

0

5.4 L2 Auxiliary Correction Error Check

For all products, the auxiliary corrections within the Geophysical Group are checked for the default error value (32767).

Number of products with errors:

0

5.5 L2 Measurement Confidence Data Check

CryoSat L2 data includes a measurement confidence flag for each 20-Hz measurement record. The bit value of this flag indicates any problems when set.

Number of products with errors:

5.6 L2 Range Measurement Check

CryoSat L2 data includes an Ocean and Ice Range Averaging Status flag for each measurement record. The bit value of this flag indicates any problems when set.

Currently, there are two common status flags raised in the Level 2 products which are expected due to surface type. All common flags are summarised in the list below, followed by a table highlighting any additional issues which may arise from this test.

Ocean Range Averaging Status Flag: This flag is currently set for products over land and sea ice, but this is to be expected.

Ice Range Averaging Status Flag: This flag is currently set for products over land, but this is to be expected.

Number of products with errors:

72

Product	Test Failed	Description
CS_OFFL_SIR_NOPM_2_20181230T233900_20181231T000313_C001		The Ocean Range Averaging Status Flag has been set for one or more records.
CS_OFFL_SIR_NOPM_2_20181231T000539_20181231T001051_C001	Ice Range Averaging Status	The Ice Range Averaging Status Flag has been set for one or more records.
CS_OFFL_SIR_NOPM_2_20181231T001832_20181231T002853_C001	Ocean Range Averaging Status	The Ocean Range Averaging Status Flag has been set for one or more records.

00. 0551. 019. NOPM 0. 004040047000400. 004040047005400. 0004	Occasion Decree Accession Obstac	The Ocean Range Averaging Status Flag has been set for one or more
CS_OFFL_SIR_NOPM_2_20181231T003432_20181231T005122_C001	Ocean Range Averaging Status	records. The Ocean Range Averaging Status Flag has been set for one or more
CS_OFFL_SIR_NOPM_2_20181231T011419_20181231T012617_C001	Ocean Range Averaging Status	records. The Ocean Range Averaging Status Flag has been set for one or more
CS_OFFL_SIR_NOPM_2_20181231T012623_20181231T013211_C001	Ocean Range Averaging Status	records. The Ocean Range Averaging Status Flag has been set for one or more
CS_OFFL_SIR_NOPM_2_20181231T013729_20181231T014204_C001	Ocean Range Averaging Status	records.
CS_OFFL_SIR_NOPM_2_20181231T014538_20181231T015124_C001	Ice Range Averaging Status	The Ice Range Averaging Status Flag has been set for one or more records.
CS_OFFL_SIR_NOPM_2_20181231T015758_20181231T023042_C001	Ocean Range Averaging Status	The Ocean Range Averaging Status Flag has been set for one or more records.
CS_OFFL_SIR_NOPM_2_20181231T024413_20181231T024510_C001	Ocean Range Averaging Status	The Ocean Range Averaging Status Flag has been set for one or more records.
CS_OFFL_SIR_NOPM_2_20181231T030232_20181231T032020_C001	Ocean Range Averaging Status	The Ocean Range Averaging Status Flag has been set for one or more records.
CS_OFFL_SIR_NOPM_2_20181231T032506_20181231T033017_C001	Ice Range Averaging Status	The Ice Range Averaging Status Flag has been set for one or more records.
CS_OFFL_SIR_NOPM_2_20181231T033642_20181231T035830_C001	Ocean Range Averaging Status	The Ocean Range Averaging Status Flag has been set for one or more records.
CS_OFFL_SIR_NOPM_2_20181231T040005_20181231T041048_C001	Ocean Range Averaging Status	The Ocean Range Averaging Status Flag has been set for one or more records.
CS_OFFL_SIR_NOPM_2_20181231T044022_20181231T045945_C001	Ocean Range Averaging Status	The Ocean Range Averaging Status Flag has been set for one or more records.
CS_OFFL_SIR_NOPM_2_20181231T051621_20181231T054859_C001	Ocean Range Averaging Status	The Ocean Range Averaging Status Flag has been set for one or more records.
CS_OFFL_SIR_NOPM_2_20181231T060513_20181231T062406_C001	Ocean Range Averaging Status	The Ocean Range Averaging Status Flag has been set for one or more records.
CS_OFFL_SIR_NOPM_2_20181231T062434_20181231T063733_C001	Ocean Range Averaging Status	The Ocean Range Averaging Status Flag has been set for one or more
CS OFFL SIR NOPM 2 20181231T064630 20181231T064827 C001	Ice Range Averaging Status	records. The Ice Range Averaging Status Flag has been set for one or more
CS OFFL SIR NOPM 2 20181231T065530 20181231T071050 C001	Ocean Range Averaging Status	records. The Ocean Range Averaging Status Flag has been set for one or more
CS OFFL SIR NOPM 2 20181231T071253 20181231T072215 C001	Ocean Range Averaging Status	records. The Ocean Range Averaging Status Flag has been set for one or more
		records. The Ocean Range Averaging Status Flag has been set for one or more
CS_OFFL_SIR_NOPM_2_20181231T074442_20181231T074741_C001	Ocean Range Averaging Status	records. The Ocean Range Averaging Status Flag has been set for one or more
CS_OFFL_SIR_NOPM_2_20181231T074808_20181231T080135_C001	Ocean Range Averaging Status	records. The Ice Range Averaging Status Flag has been set for one or more
CS_OFFL_SIR_NOPM_2_20181231T082454_20181231T082750_C001	Ice Range Averaging Status	records. The Ice Range Averaging Status Flag has been set for one or more
CS_OFFL_SIR_NOPM_2_20181231T082759_20181231T083230_C001	Ice Range Averaging Status	records.
CS_OFFL_SIR_NOPM_2_20181231T083504_20181231T084919_C001	Ocean Range Averaging Status	The Ocean Range Averaging Status Flag has been set for one or more records.
CS_OFFL_SIR_NOPM_2_20181231T093625_20181231T100000_C001	Ocean Range Averaging Status	The Ocean Range Averaging Status Flag has been set for one or more records.
CS_OFFL_SIR_NOPM_2_20181231T100301_20181231T101130_C001	Ice Range Averaging Status	The Ice Range Averaging Status Flag has been set for one or more records.
CS_OFFL_SIR_NOPM_2_20181231T101417_20181231T103934_C001	Ocean Range Averaging Status	The Ocean Range Averaging Status Flag has been set for one or more records.
CS_OFFL_SIR_NOPM_2_20181231T111057_20181231T112214_C001	Ocean Range Averaging Status	The Ocean Range Averaging Status Flag has been set for one or more records.
CS_OFFL_SIR_NOPM_2_20181231T112746_20181231T113819_C001	Ocean Range Averaging Status	The Ocean Range Averaging Status Flag has been set for one or more records.
CS_OFFL_SIR_NOPM_2_20181231T114513_20181231T114930_C001	Ice Range Averaging Status	The Ice Range Averaging Status Flag has been set for one or more records.
CS_OFFL_SIR_NOPM_2_20181231T115325_20181231T122025_C001	Ocean Range Averaging Status	The Ocean Range Averaging Status Flag has been set for one or more records.
CS_OFFL_SIR_NOPM_2_20181231T123032_20181231T123110_C001	Ocean Range Averaging Status	The Ocean Range Averaging Status Flag has been set for one or more records.
CS_OFFL_SIR_NOPM_2_20181231T124550_20181231T130128_C001	Ocean Range Averaging Status	The Ocean Range Averaging Status Flag has been set for one or more records.
CS_OFFL_SIR_NOPM_2_20181231T130658_20181231T131711_C001	Ocean Range Averaging Status	The Ocean Range Averaging Status Flag has been set for one or more records.
CS_OFFL_SIR_NOPM_2_20181231T132425_20181231T133010_C001	Ice Range Averaging Status	The Ice Range Averaging Status Flag has been set for one or more records.
CS_OFFL_SIR_NOPM_2_20181231T133305_20181231T133750_C001	Ocean Range Averaging Status	The Ocean Range Averaging Status Flag has been set for one or more
CS_OFFL_SIR_NOPM_2_20181231T140913_20181231T141006_C001	Ocean Range Averaging Status	records. The Ocean Range Averaging Status Flag has been set for one or more
CS_OFFL_SIR_NOPM_2_20181231T142322_20181231T145656_C001	Ocean Range Averaging Status	records. The Ocean Range Averaging Status Flag has been set for one or more
CS OFFL SIR NOPM 2 20181231T150329 20181231T150841 C001	Ice Range Averaging Status	records. The Ice Range Averaging Status Flag has been set for one or more
CS OFFL SIR NOPM 2 20181231T151318 20181231T153002 C001	Ocean Range Averaging Status	records. The Ocean Range Averaging Status Flag has been set for one or more
CS_OFFL_SIR_NOPM_2_20181231T160157_20181231T163038_C001	Ocean Range Averaging Status	records. The Ocean Range Averaging Status Flag has been set for one or more
CS OFFL SIR NOPM 2 20181231T163048 20181231T163550 C001	Ocean Range Averaging Status	records. The Ocean Range Averaging Status Flag has been set for one or more
		records. The Ice Range Averaging Status Flag has been set for one or more
CS_OFFL_SIR_NOPM_2_20181231T164132_20181231T164329_C001	Ice Range Averaging Status	records. The Ice Range Averaging Status Flag has been set for one or more
CS_OFFL_SIR_NOPM_2_20181231T164335_20181231T164749_C001	Ice Range Averaging Status	records. The Ocean Range Averaging Status Flag has been set for one or more
CS_OFFL_SIR_NOPM_2_20181231T174335_20181231T175453_C001	Ocean Range Averaging Status	records. The Ocean Range Averaging Status Flag has been set for one or more
CS_OFFL_SIR_NOPM_2_20181231T175746_20181231T180017_C001	Ocean Range Averaging Status	records.
CS_OFFL_SIR_NOPM_2_20181231T180022_20181231T181507_C001	Ocean Range Averaging Status	The Ocean Range Averaging Status Flag has been set for one or more records.
CS_OFFL_SIR_NOPM_2_20181231T181706_20181231T182227_C001	Ice Range Averaging Status	The Ice Range Averaging Status Flag has been set for one or more records.
CS_OFFL_SIR_NOPM_2_20181231T182246_20181231T182457_C001	Ice Range Averaging Status	The Ice Range Averaging Status Flag has been set for one or more records.
CS_OFFL_SIR_NOPM_2_20181231T183337_20181231T184601_C001	Ocean Range Averaging Status	The Ocean Range Averaging Status Flag has been set for one or more records.
CS_OFFL_SIR_NOPM_2_20181231T184737_20181231T190445_C001	Ocean Range Averaging Status	The Ocean Range Averaging Status Flag has been set for one or more records.
CS_OFFL_SIR_NOPM_2_20181231T192650_20181231T193704_C001	Ocean Range Averaging Status	The Ocean Range Averaging Status Flag has been set for one or more records.

CS_OFFL_SIR_NOPM_2_20181231T193907_20181231T195402_C001	Ocean Range Averaging Status	The Ocean Range Averaging Status Flag has been set for one or more records.
CS_OFFL_SIR_NOPM_2_20181231T195632_20181231T200126_C001	Ice Range Averaging Status	The Ice Range Averaging Status Flag has been set for one or more records.
CS_OFFL_SIR_NOPM_2_20181231T200131_20181231T200138_C001	Ice Range Averaging Status	The Ice Range Averaging Status Flag has been set for one or more records.
CS_OFFL_SIR_NOPM_2_20181231T200935_20181231T201340_C001	Ocean Range Averaging Status	The Ocean Range Averaging Status Flag has been set for one or more records.
CS_OFFL_SIR_NOPM_2_20181231T202729_20181231T204027_C001	Ocean Range Averaging Status	The Ocean Range Averaging Status Flag has been set for one or more records.
CS_OFFL_SIR_NOPM_2_20181231T211753_20181231T213324_C001	Ocean Range Averaging Status	The Ocean Range Averaging Status Flag has been set for one or more records.
CS_OFFL_SIR_NOPM_2_20181231T213610_20181231T214054_C001	Ice Range Averaging Status	The Ice Range Averaging Status Flag has been set for one or more records.
CS_OFFL_SIR_NOPM_2_20181231T214727_20181231T221404_C001	Ocean Range Averaging Status	The Ocean Range Averaging Status Flag has been set for one or more records.
CS_OFFL_SIR_NOPM_2_20181231T224711_20181231T231233_C001	Ocean Range Averaging Status	The Ocean Range Averaging Status Flag has been set for one or more records.
CS_OFFL_SIR_NOPM_2_20181231T231559_20181231T231954_C001	Ice Range Averaging Status	The Ice Range Averaging Status Flag has been set for one or more records.
CS_OFFL_SIR_NOPM_2_20181231T232701_20181231T233809_C001	Ocean Range Averaging Status	The Ocean Range Averaging Status Flag has been set for one or more records.
CS_OFFL_SIR_NOPM_2_20181231T234342_20181231T235337_C001	Ocean Range Averaging Status	The Ocean Range Averaging Status Flag has been set for one or more records.
CS_OFFL_SIR_NOPN_2_20181231T140825_20181231T140913_C001	Ocean Range Averaging Status	The Ocean Range Averaging Status Flag has been set for one or more records.
CS_OFFL_SIR_NOPN_2_20181231T200320_20181231T200559_C001	Ocean Range Averaging Status	The Ocean Range Averaging Status Flag has been set for one or more records.
CS_OFFL_SIR_NOPN_2_20181231T204411_20181231T204448_C001	Ocean Range Averaging Status	The Ocean Range Averaging Status Flag has been set for one or more records.
CS_OFFL_SIR_NOPN_2_20181231T204507_20181231T204926_C001	Ocean Range Averaging Status	The Ocean Range Averaging Status Flag has been set for one or more records.
CS_OFFL_SIR_NOPR_2_20181231T105234_20181231T105330_C001	Ocean Range Averaging Status	The Ocean Range Averaging Status Flag has been set for one or more records.
CS_OFFL_SIR_NOPR_2_20181231T232454_20181231T232700_C001	Ocean Range Averaging Status	The Ocean Range Averaging Status Flag has been set for one or more records.

5.7 L2 SWH and Backscatter Measurement Check

CryoSat L2 data includes a SWH Averaging Status flag and an Ocean and Ice Backscatter Averaging Status flag for each measurement record. The bit value of this flag indicates any problems when set.

Currently, there are three common status flags raised in the Level 2 products which are expected due to surface type. All common flags are summarised in the list below, followed by a table highlighting any additional issues which may arise from this test.

SWH Averaging Status Flag: This flag is currently set for products over land and sea ice, but this is to be expected.

Ocean Backscatter Averaging Status Flag: This flag is currently set for products over land and sea ice, but this is to be expected.

Ice Backscatter Averaging Status Flag: This flag is currently set for products over land, but this is to be expected.

Number of products with errors:

Product	Test Failed	Description
CS_OFFL_SIR_NOPM_2_20181230T233900_20181231T000313_C001	SWH Averaging Status, Ocean Backscatter Averaging Status	The SWH and Ocean Averaging Status Flags have been set for one or more records.
CS_OFFL_SIR_NOPM_2_20181231T000539_20181231T001051_C001	Ice Backscatter Averaging Status	The Ice Backscatter Averaging Status Flag has been set for one or more records.
CS_OFFL_SIR_NOPM_2_20181231T001832_20181231T002853_C001	SWH Averaging Status, Ocean Backscatter Averaging Status	The SWH and Ocean Averaging Status Flags have been set for one or more records.
CS_OFFL_SIR_NOPM_2_20181231T003432_20181231T005122_C001	SWH Averaging Status, Ocean Backscatter Averaging Status	The SWH and Ocean Averaging Status Flags have been set for one or more records.
CS_OFFL_SIR_NOPM_2_20181231T011419_20181231T012617_C001	SWH Averaging Status, Ocean Backscatter Averaging Status	The SWH and Ocean Averaging Status Flags have been set for one or more records.
CS_OFFL_SIR_NOPM_2_20181231T012623_20181231T013211_C001	SWH Averaging Status, Ocean Backscatter Averaging Status	The SWH and Ocean Averaging Status Flags have been set for one or more records.
CS_OFFL_SIR_NOPM_2_20181231T013729_20181231T014204_C001	SWH Averaging Status, Ocean Backscatter Averaging Status	The SWH and Ocean Averaging Status Flags have been set for one or more records.
CS_OFFL_SIR_NOPM_2_20181231T014538_20181231T015124_C001	Ice Backscatter Averaging Status	The Ice Backscatter Averaging Status Flag has been set for one or more records.
CS_OFFL_SIR_NOPM_2_20181231T015758_20181231T023042_C001	SWH Averaging Status, Ocean Backscatter Averaging Status	The SWH and Ocean Averaging Status Flags have been set for one or more records.
CS_OFFL_SIR_NOPM_2_20181231T024413_20181231T024510_C001	SWH Averaging Status, Ocean Backscatter Averaging Status	The SWH and Ocean Averaging Status Flags have been set for one or more records.
CS_OFFL_SIR_NOPM_2_20181231T030232_20181231T032020_C001	SWH Averaging Status, Ocean Backscatter Averaging Status	The SWH and Ocean Averaging Status Flags have been set for one or more records.
CS_OFFL_SIR_NOPM_2_20181231T032506_20181231T033017_C001	Ice Backscatter Averaging Status	The Ice Backscatter Averaging Status Flag has been set for one or more records.
CS_OFFL_SIR_NOPM_2_20181231T033642_20181231T035830_C001	SWH Averaging Status, Ocean Backscatter Averaging Status	The SWH and Ocean Averaging Status Flags have been set for one or more records.
CS_OFFL_SIR_NOPM_2_20181231T040005_20181231T041048_C001	SWH Averaging Status, Ocean Backscatter Averaging Status	The SWH and Ocean Averaging Status Flags have been set for one or more records.
CS_OFFL_SIR_NOPM_2_20181231T044022_20181231T045945_C001	SWH Averaging Status, Ocean Backscatter Averaging Status	The SWH and Ocean Averaging Status Flags have been set for one or more records.
CS_OFFL_SIR_NOPM_2_20181231T050700_20181231T050919_C001	Ice Backscatter Averaging Status	The Ice Backscatter Averaging Status Flag has been set for one or more records.
CS_OFFL_SIR_NOPM_2_20181231T051621_20181231T054859_C001	SWH Averaging Status, Ocean Backscatter Averaging Status	The SWH and Ocean Averaging Status Flags have been set for one or more records.
CS_OFFL_SIR_NOPM_2_20181231T060513_20181231T062406_C001	SWH Averaging Status, Ocean Backscatter Averaging Status	The SWH and Ocean Averaging Status Flags have been set for one or more records.
CS_OFFL_SIR_NOPM_2_20181231T062434_20181231T063733_C001	SWH Averaging Status, Ocean Backscatter Averaging Status	The SWH and Ocean Averaging Status Flags have been set for one or more records.
CS_OFFL_SIR_NOPM_2_20181231T064630_20181231T064827_C001	Ice Backscatter Averaging Status	The Ice Backscatter Averaging Status Flag has been set for one or more records.
CS_OFFL_SIR_NOPM_2_20181231T065003_20181231T065329_C001	Ice Backscatter Averaging Status	The Ice Backscatter Averaging Status Flag has been set for one or more records.
CS_OFFL_SIR_NOPM_2_20181231T065530_20181231T071050_C001	SWH Averaging Status, Ocean Backscatter Averaging Status	The SWH and Ocean Averaging Status Flags have been set for one or more records.
CS_OFFL_SIR_NOPM_2_20181231T071253_20181231T072215_C001	SWH Averaging Status, Ocean Backscatter Averaging Status	The SWH and Ocean Averaging Status Flags have been set for one or more records.
CS_OFFL_SIR_NOPM_2_20181231T074442_20181231T074741_C001	SWH Averaging Status, Ocean Backscatter Averaging Status	The SWH and Ocean Averaging Status Flags have been set for one or more records.
CS_OFFL_SIR_NOPM_2_20181231T074808_20181231T080135_C001	SWH Averaging Status, Ocean Backscatter Averaging Status	The SWH and Ocean Averaging Status Flags have been set for one or more records.

CS_OFFL_SIR_NOPM_2_20181231T082454_20181231T082750_C001 Ice Backscatter Averaging Status The Ice Backscatter Averaging Status Flag has been set for one or more CS OFFL SIR NOPM 2 20181231T082759 20181231T083230 C001 Ice Backscatter Averaging Status SWH Averaging Status, Ocean The SWH and Ocean Averaging Status Flags have been set for one or CS_OFFL_SIR_NOPM_2_20181231T083504_20181231T084919_C001 Backscatter Averaging Status more record SWH Averaging Status, Ocean The SWH and Ocean Averaging Status Flags have been set for one or CS_OFFL_SIR_NOPM_2_20181231T093625_20181231T100000_C001 Backscatter Averaging Status more records The Ice Backscatter Averaging Status Flag has been set for one or more CS OFFL SIR NOPM 2 20181231T100301 20181231T101130 C001 Ice Backscatter Averaging Status records SWH Averaging Status, Ocean The SWH and Ocean Averaging Status Flags have been set for one or CS_OFFL_SIR_NOPM_2_20181231T101417_20181231T103934_C001 Backscatter Averaging Status more record The SWH and Ocean Averaging Status Flags have been set for one or SWH Averaging Status, Ocean CS OFFL SIR NOPM 2 20181231T111057 20181231T112214 C001 Backscatter Averaging Status SWH Averaging Status, Ocean The SWH and Ocean Averaging Status Flags have been set for one or CS OFFL SIR NOPM 2 20181231T112746 20181231T113819 C001 Backscatter Averaging Status more records The Ice Backscatter Averaging Status Flag has been set for one or more CS_OFFL_SIR_NOPM_2_20181231T114513_20181231T114930_C001 Ice Backscatter Averaging Status records SWH Averaging Status, Ocean The SWH and Ocean Averaging Status Flags have been set for one or CS OFFL SIR NOPM 2 20181231T115325 20181231T122025 C001 Backscatter Averaging Status SWH Averaging Status, Ocean The SWH and Ocean Averaging Status Flags have been set for one or CS_OFFL_SIR_NOPM_2_20181231T123032_20181231T123110_C001 Backscatter Averaging Status more records The SWH and Ocean Averaging Status Flags have been set for one or SWH Averaging Status, Ocean CS_OFFL_SIR_NOPM_2_20181231T124550_20181231T130128_C001 Backscatter Averaging Status more records. SWH Averaging Status, Ocean The SWH and Ocean Averaging Status Flags have been set for one or CS_OFFL_SIR_NOPM_2_20181231T130658_20181231T131711_C001 Backscatter Averaging Status more records The Ice Backscatter Averaging Status Flag has been set for one or more CS_OFFL_SIR_NOPM_2_20181231T132425_20181231T133010_C001 Ice Backscatter Averaging Status records SWH Averaging Status, Ocean The SWH and Ocean Averaging Status Flags have been set for one or CS_OFFL_SIR_NOPM_2_20181231T133305_20181231T133750_C001 Backscatter Averaging Status more records SWH Averaging Status, Ocean The SWH and Ocean Averaging Status Flags have been set for one or CS OFFL SIR NOPM 2 20181231T140913 20181231T141006 C001 Backscatter Averaging Status SWH Averaging Status, Ocean The SWH and Ocean Averaging Status Flags have been set for one or CS OFFL SIR NOPM 2 20181231T142322 20181231T145656 C001 Backscatter Averaging Status more records The Ice Backscatter Averaging Status Flag has been set for one or more CS_OFFL_SIR_NOPM_2_20181231T150329_20181231T150841_C001 Ice Backscatter Averaging Status SWH Averaging Status, Ocean The SWH and Ocean Averaging Status Flags have been set for one or CS_OFFL_SIR_NOPM_2_20181231T151318_20181231T153002_C001 Backscatter Averaging Status more records SWH Averaging Status, Ocean The SWH and Ocean Averaging Status Flags have been set for one or CS_OFFL_SIR_NOPM_2_20181231T160157_20181231T163038_C001 Backscatter Averaging Status more records The SWH and Ocean Averaging Status Flags have been set for one or SWH Averaging Status, Ocean CS_OFFL_SIR_NOPM_2_20181231T163048_20181231T163550_C001 Backscatter Averaging Status more records The Ice Backscatter Averaging Status Flag has been set for one or more CS OFFL SIR NOPM 2 20181231T164132 20181231T164329 C001 Ice Backscatter Averaging Status records The Ice Backscatter Averaging Status Flag has been set for one or more CS_OFFL_SIR_NOPM_2_20181231T164335_20181231T164749_C001 Ice Backscatter Averaging Status records The SWH and Ocean Averaging Status Flags have been set for one or SWH Averaging Status, Ocean CS OFFL SIR NOPM 2 20181231T174335 20181231T175453 C001 Backscatter Averaging Status more records The SWH and Ocean Averaging Status Flags have been set for one or SWH Averaging Status, Ocean CS_OFFL_SIR_NOPM_2_20181231T175746_20181231T180017_C001 Backscatter Averaging Status more records SWH Averaging Status, Ocean The SWH and Ocean Averaging Status Flags have been set for one or CS OFFL SIR NOPM 2 20181231T180022 20181231T181507 C001 Backscatter Averaging Status more records The Ice Backscatter Averaging Status Flag has been set for one or more CS_OFFL_SIR_NOPM_2_20181231T181706_20181231T182227_C001 Ice Backscatter Averaging Status ecords The Ice Backscatter Averaging Status Flag has been set for one or more CS_OFFL_SIR_NOPM_2_20181231T182246_20181231T182457_C001 Ice Backscatter Averaging Status records SWH Averaging Status, Ocean The SWH and Ocean Averaging Status Flags have been set for one or CS_OFFL_SIR_NOPM_2_20181231T183337_20181231T184601_C001 Backscatter Averaging Status more records SWH Averaging Status, Ocean The SWH and Ocean Averaging Status Flags have been set for one or CS OFFL SIR NOPM 2 20181231T184737 20181231T190445 C001 Backscatter Averaging Status more records SWH Averaging Status, Ocean The SWH and Ocean Averaging Status Flags have been set for one or CS_OFFL_SIR_NOPM_2_20181231T192650_20181231T193704_C001 Backscatter Averaging Status more records. The SWH and Ocean Averaging Status Flags have been set for one or SWH Averaging Status, Ocean CS_OFFL_SIR_NOPM_2_20181231T193907_20181231T195402_C001 Backscatter Averaging Status more records catter Averaging Status Flag has been set for one or more CS OFFL SIR NOPM 2 20181231T195632 20181231T200126 C001 Ice Backscatter Averaging Status ecords The Ice Backscatter Averaging Status Flag has been set for one or more CS_OFFL_SIR_NOPM_2_20181231T200131_20181231T200138_C001 Ice Backscatter Averaging Status records The Ice Backscatter Averaging Status Flag has been set for one or more CS OFFL SIR NOPM 2 20181231T200202 20181231T200320 C001 Ice Backscatter Averaging Status records The SWH and Ocean Averaging Status Flags have been set for one or SWH Averaging Status, Ocean CS OFFL SIR NOPM 2 20181231T200935 20181231T201340 C001 Backscatter Averaging Status more records SWH Averaging Status, Ocean The SWH and Ocean Averaging Status Flags have been set for one or CS_OFFL_SIR_NOPM_2_20181231T202729_20181231T204027_C001 Backscatter Averaging Status more records The SWH and Ocean Averaging Status Flags have been set for one or SWH Averaging Status, Ocean CS OFFL SIR NOPM 2 20181231T211753 20181231T213324 C001 Backscatter Averaging Status more records The Ice Backs atter Averaging Status Flag has been set for one or more CS OFFL SIR NOPM 2 20181231T213610 20181231T214054 C001 Ice Backscatter Averaging Status records SWH Averaging Status, Ocean The SWH and Ocean Averaging Status Flags have been set for one or CS_OFFL_SIR_NOPM_2_20181231T214727_20181231T221404_C001 Backscatter Averaging Status more reco SWH Averaging Status, Ocean The SWH and Ocean Averaging Status Flags have been set for one or CS OFFL SIR NOPM 2 20181231T224711 20181231T231233 C001 Backscatter Averaging Status The Ice Backscatter Averaging Status Flag has been set for one or more CS OFFL SIR NOPM 2 20181231T231559 20181231T231954 C001 Ice Backscatter Averaging Status records SWH Averaging Status, Ocean The SWH and Ocean Averaging Status Flags have been set for one or CS_OFFL_SIR_NOPM_2_20181231T232701_20181231T233809_C001 Backscatter Averaging Status more records SWH Averaging Status, Ocean The SWH and Ocean Averaging Status Flags have been set for one or CS OFFL SIR NOPM 2 20181231T234342 20181231T235337 C001 Backscatter Averaging Status more records The SWH and Ocean Averaging Status Flags have been set for one or SWH Averaging Status, Ocean CS_OFFL_SIR_NOPN_2_20181231T140825_20181231T140913_C001 Backscatter Averaging Status more records The SWH and Ocean Averaging Status Flags have been set for one or SWH Averaging Status, Ocean CS_OFFL_SIR_NOPN_2_20181231T200320_20181231T200559_C001 Backscatter Averaging Status more records. SWH Averaging Status, Ocean The SWH and Ocean Averaging Status Flags have been set for one or CS OFFL SIR NOPN 2 20181231T204411 20181231T204448 C001 Backscatter Averaging Status SWH Averaging Status, Ocean The SWH and Ocean Averaging Status Flags have been set for one or CS_OFFL_SIR_NOPN_2_20181231T204507_20181231T204926_C001 Backscatter Averaging Status more records. SWH Averaging Status, Ocean The SWH and Ocean Averaging Status Flags have been set for one or CS_OFFL_SIR_NOPR_2_20181231T105234_20181231T105330_C001 Backscatter Averaging Status SWH Averaging Status, Ocean The SWH and Ocean Averaging Status Flags have been set for one or CS OFFL SIR NOPR 2 20181231T232454 20181231T232700 C001 Backscatter Averaging Status

The Ice Backscatter Averaging Status Flag has been set for one or more

5.8 L2 Ocean Retracking Quality Check

CryoSat L2 data includes an ocean retracking quality flag for each 20-Hz measurement record. The bit value of this flag indicates any problems when set.

Ocean Retracking Quality Flag: This flag is currently set for products over land and sea ice, but this is to be expected. The number of products with this error flag set is given below.

Number of products with errors:

57