



1. Overview

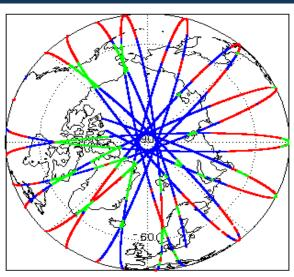
Report Production:	04-Mar-2019
Processor Used:	CryoSat Ocean Processor
Data Used:	Intermediate Ocean Products (IOP) L1B, L2 & P2P Science Data

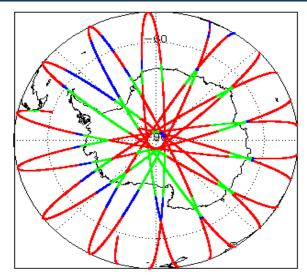
Check	L1 & L2	P2P
Server check: science-pds.cryosat.esa.int	Nominal	Nominal
Server check: calval-pds.cryosat.esa.int	Nominal	Nominal
Product Software Check	Nominal	Nominal
Product Format Check	Nominal	Nominal
Product Header Analysis	Nominal	Nominal
Auxiliary Data File Usage Check	Nominal	Nominal
Auxiliary Correction Error Check	Nominal	Nominal
Measurement Confidence Data Check	See Section 4.5, 4.6	Nominal
Range, SWH & Backscatter Measurement Check	See Section 5.6, 5.7	See Section 6.6, 6.7
Ocean Retracking Quality Check	See Section 5.8	See Section 6.8

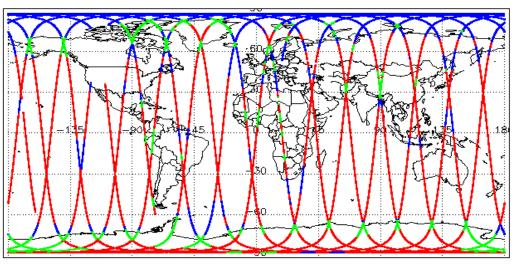
MISSION / INSULUMENT NEWS	
25-Feb-2019	None
26-Feb-2019	None

27-Feb-2019 Nothing planned

2. Global Coverage









3. Instrument Configuration

The SIRAL instrument configuration for the day of acquisition is provided below.

SIRAL instrument(s) in use: SIRAL - A

4. IOP Level 1B Data Quality Check

4.1 L1B Product Format Check

Each product, retrieved and unpacked from the science server, is checked to ensure it consists of both an XML header file (.HDR) and a binary product file (.DBL).

Number of products with errors:

0

4.2 L1B Product Header Analysis

For all products, a series of pre-defined checks are performed on the MPH and SPH in order to identify any inconsistencies and/or errors raised by the ground-segment processing chain.

4.3 L1B Auxilary Data File Usage Check

Each product is checked for missing Data Set Descriptors with respect to a pre-determined baseline and also to check the validity of Auxiliary Data Files is correct.

Number of products with errors:

4.4 L1B Auxiliary Correction Error Check

CryoSat L1B data includes a correction error flag for each measurement record. The bit value of this flag indicates any problems when set.

Number of products with errors:

4.5 L1B Measurement Confidence Data Check

CryoSat L1B data includes a measurement confidence flag for each measurement record. The bit value of this flag indicates any problems when set.

Attitude Correction Missing: This flag is currently set in error for IOPR products due to a configuration issue. This is being investigated and will be updated in the next SW update.

Number of products with errors:

4.6 L1B Waveform Group Data Check

CryoSat L1B data includes a waveform data flag for each measurement record. The bit value of this flag indicates any problems when set.

Loss of Echo Flag: This flag is currently set for products over land, but this is to be expected.

Number of products with errors:

16

Product	Test Failed	Description
CS_OFFL_SIR_IOPM1B_20190226T102955_20190226T103142_C001	Loss of Echo	The tracking echo is missing for one or more records
CS_OFFL_SIR_IOPM1B_20190226T133416_20190226T133854_C001	Loss of Echo	The tracking echo is missing for one or more records
CS_OFFL_SIR_IOPM1B_20190226T154542_20190226T155353_C001	Loss of Echo	The tracking echo is missing for one or more records
CS_OFFL_SIR_IOPM1B_20190226T184519_20190226T184539_C001	Loss of Echo	The tracking echo is missing for one or more records
CS_OFFL_SIR_IOPN1B_20190226T004349_20190226T004428_C001	Loss of Echo	The tracking echo is missing for one or more records
CS_OFFL_SIR_IOPN1B_20190226T040048_20190226T040208_C001	Loss of Echo	The tracking echo is missing for one or more records
CS_OFFL_SIR_IOPN1B_20190226T044056_20190226T044705_C001	Loss of Echo	The tracking echo is missing for one or more records
CS_OFFL_SIR_IOPN1B_20190226T071920_20190226T072414_C001	Loss of Echo	The tracking echo is missing for one or more records
CS_OFFL_SIR_IOPN1B_20190226T135003_20190226T135303_C001	Loss of Echo	The tracking echo is missing for one or more records
CS_OFFL_SIR_IOPN1B_20190226T170902_20190226T171117_C001	Loss of Echo	The tracking echo is missing for one or more records
CS_OFFL_SIR_IOPN1B_20190226T181244_20190226T181421_C001	Loss of Echo	The tracking echo is missing for one or more records
CS_OFFL_SIR_IOPN1B_20190226T221254_20190226T221324_C001	Loss of Echo	The tracking echo is missing for one or more records
CS_OFFL_SIR_IOPN1B_20190226T235509_20190226T235600_C001	Loss of Echo	The tracking echo is missing for one or more records
CS_OFFL_SIR_IOPR1B_20190226T003146_20190226T004154_C001	Loss of Echo	The tracking echo is missing for one or more records
CS_OFFL_SIR_IOPR1B_20190226T135304_20190226T140048_C001	Loss of Echo	The tracking echo is missing for one or more records
CS_OFFL_SIR_IOPR1B_20190226T234417_20190226T235111_C001	Loss of Echo	The tracking echo is missing for one or more records

5. IOP Level 2 Data Quality Check

5.1 L2 Product Format Check

Each product, retrieved and unpacked from the science server, is checked to ensure it consists of both an XML header file (.HDR) and a binary product file (.DBL).

Number of products with errors:

5.2 L2 Product Header Analysis

For all products, a series of pre-defined checks are performed on the MPH and SPH in order to identify any inconsistencies and/or errors raised by the ground-segment processing chain.

Number of products with errors:

5.3 L2 Auxiliary Data File Usage Check

Each product is checked for missing Data Set Descriptors with respect to a pre-determined baseline and also to check the validity of Auxiliary Data Files is correct.

Number of products with errors:

5.4 L2 Auxiliary Correction Error Check

For all products, the auxiliary corrections within the Geophysical Group are checked for the default error value (32767).

Number of products with errors:

0

5.5 L2 Measurement Confidence Data Check

CryoSat L2 data includes a measurement confidence flag for each 20-Hz measurement record. The bit value of this flag indicates any problems when set.

Number of products with errors:

5.6 L2 Range Measurement Check

CryoSat L2 data includes an Ocean and Ice Range Averaging Status flag for each measurement record. The bit value of this flag indicates any problems when set.

Currently, there are two common status flags raised in the Level 2 products which are expected due to surface type. All common flags are summarised in the list below, followed by a table highlighting any additional issues which may arise from this test.

Ocean Range Averaging Status Flag: This flag is currently set for products over land and sea ice, but this is to be expected.

Ice Range Averaging Status Flag: This flag is currently set for products over land, but this is to be expected.

Number of products with errors:

84

Product	Test Failed	Description
CS_OFFL_SIR_IOPM_2_20190225T235738_20190226T002009_C001	Ocean Range Averaging Status	The Ocean Range Averaging Status Flag has been set for one or more records.
CS_OFFL_SIR_IOPM_2_20190226T002255_20190226T003146_C001	Ucean Range Averaging Status	The Ocean Range Averaging Status Flag has been set for one or more records.

CC OFFI CID IODM 2 20400226T004442 20400226T004757 C004	Occan Banga Avananing Status	The Ocean Range Averaging Status Flag has been set for one or more
CS_OFFL_SIR_IOPM_2_20190226T004443_20190226T004757_C001	Ocean Range Averaging Status	records. The Ocean Range Averaging Status Flag has been set for one or more
CS_OFFL_SIR_IOPM_2_20190226T010408_20190226T012357_C001	Ocean Range Averaging Status	records. The Ice Range Averaging Status Flag has been set for one or more
CS_OFFL_SIR_IOPM_2_20190226T012607_20190226T013102_C001	Ice Range Averaging Status	records. The Ocean Range Averaging Status Flag has been set for one or more
CS_OFFL_SIR_IOPM_2_20190226T013636_20190226T020940_C001	Ocean Range Averaging Status	records. The Ocean Range Averaging Status Flag has been set for one or more
CS_OFFL_SIR_IOPM_2_20190226T023308_20190226T025839_C001	Ocean Range Averaging Status	records. The Ice Range Averaging Status Flag has been set for one or more
CS_OFFL_SIR_IOPM_2_20190226T030814_20190226T031007_C001	Ice Range Averaging Status	records.
CS_OFFL_SIR_IOPM_2_20190226T031645_20190226T032417_C001	Ocean Range Averaging Status	The Ocean Range Averaging Status Flag has been set for one or more records.
CS_OFFL_SIR_IOPM_2_20190226T032420_20190226T033232_C001	Ocean Range Averaging Status	The Ocean Range Averaging Status Flag has been set for one or more records.
CS_OFFL_SIR_IOPM_2_20190226T033302_20190226T033428_C001	Ocean Range Averaging Status	The Ocean Range Averaging Status Flag has been set for one or more records.
CS_OFFL_SIR_IOPM_2_20190226T033909_20190226T034700_C001	Ocean Range Averaging Status	The Ocean Range Averaging Status Flag has been set for one or more records.
CS_OFFL_SIR_IOPM_2_20190226T040208_20190226T040509_C001	Ice Range Averaging Status	The Ice Range Averaging Status Flag has been set for one or more records.
CS_OFFL_SIR_IOPM_2_20190226T040720_20190226T042309_C001	Ocean Range Averaging Status	The Ocean Range Averaging Status Flag has been set for one or more records.
CS_OFFL_SIR_IOPM_2_20190226T042523_20190226T044015_C001	Ocean Range Averaging Status	The Ocean Range Averaging Status Flag has been set for one or more records.
CS_OFFL_SIR_IOPM_2_20190226T044706_20190226T044919_C001	Ice Range Averaging Status	The Ice Range Averaging Status Flag has been set for one or more records.
CS_OFFL_SIR_IOPM_2_20190226T045001_20190226T045420_C001	Ice Range Averaging Status	The Ice Range Averaging Status Flag has been set for one or more records.
CS_OFFL_SIR_IOPM_2_20190226T045556_20190226T051057_C001	Ocean Range Averaging Status	The Ocean Range Averaging Status Flag has been set for one or more records.
CS_OFFL_SIR_IOPM_2_20190226T051236_20190226T052857_C001	Ocean Range Averaging Status	The Ocean Range Averaging Status Flag has been set for one or more records.
CS_OFFL_SIR_IOPM_2_20190226T055039_20190226T060225_C001	Ocean Range Averaging Status	The Ocean Range Averaging Status Flag has been set for one or more records.
CS_OFFL_SIR_IOPM_2_20190226T060710_20190226T062223_C001	Ocean Range Averaging Status	The Ocean Range Averaging Status Flag has been set for one or more records.
CS_OFFL_SIR_IOPM_2_20190226T062457_20190226T063323_C001	Ice Range Averaging Status	The Ice Range Averaging Status Flag has been set for one or more records.
CS_OFFL_SIR_IOPM_2_20190226T063532_20190226T065824_C001	Ocean Range Averaging Status	The Ocean Range Averaging Status Flag has been set for one or more records.
CS_OFFL_SIR_IOPM_2_20190226T073418_20190226T073709_C001	Ocean Range Averaging Status	The Ocean Range Averaging Status Flag has been set for one or more records.
CS_OFFL_SIR_IOPM_2_20190226T073713_20190226T080136_C001	Ocean Range Averaging Status	The Ocean Range Averaging Status Flag has been set for one or more records.
CS_OFFL_SIR_IOPM_2_20190226T080646_20190226T081136_C001	Ice Range Averaging Status	The Ice Range Averaging Status Flag has been set for one or more records.
CS_OFFL_SIR_IOPM_2_20190226T081415_20190226T084028_C001	Ocean Range Averaging Status	The Ocean Range Averaging Status Flag has been set for one or more
CS OFFL SIR IOPM 2 20190226T091309 20190226T092304 C001	Ocean Range Averaging Status	The Ocean Range Averaging Status Flag has been set for one or more
CS OFFL SIR IOPM 2 20190226T092843 20190226T094045 C001	Ocean Range Averaging Status	records. The Ocean Range Averaging Status Flag has been set for one or more
CS OFFL SIR IOPM 2 20190226T094605 20190226T095203 C001	Ice Range Averaging Status	The Ice Range Averaging Status Flag has been set for one or more
CS OFFL SIR IOPM 2 20190226T095332 20190226T102210 C001	Ocean Range Averaging Status	records. The Ocean Range Averaging Status Flag has been set for one or more
CS OFFL SIR IOPM 2 20190226T102955 20190226T103142 C001	Ocean Range Averaging Status	records. The Ocean Range Averaging Status Flag has been set for one or more
CS_OFFL_SIR_IOPM_2_20190226T104449_20190226T111918_C001	Ocean Range Averaging Status	The Ocean Range Averaging Status Flag has been set for one or more
CS_OFFL_SIR_IOPM_2_20190226T112513_20190226T113034_C001	Ice Range Averaging Status	The Ice Range Averaging Status Flag has been set for one or more
CS OFFL SIR IOPM 2 20190226T113211 20190226T113617 C001	Ocean Range Averaging Status	records. The Ocean Range Averaging Status Flag has been set for one or more
CS_OFFL_SIR_IOPM_2_20190226T113709_20190226T113831_C001	Ocean Range Averaging Status	records. The Ocean Range Averaging Status Flag has been set for one or more
CS OFFL SIR IOPM 2 20190226T120820 20190226T121100 C001	Ocean Range Averaging Status	records. The Ocean Range Averaging Status Flag has been set for one or more
CS OFFL SIR IOPM 2 20190226T121135 20190226T121205 C001	Ocean Range Averaging Status	records. The Ocean Range Averaging Status Flag has been set for one or more
CS OFFL SIR IOPM 2 20190226T122441 20190226T123313 C001	Ocean Range Averaging Status	records. The Ocean Range Averaging Status Flag has been set for one or more
CS OFFL SIR IOPM 2 20190226T123558 20190226T125846 C001	Ocean Range Averaging Status	records. The Ocean Range Averaging Status Flag has been set for one or more
CS_OFFL_SIR_IOPM_2_20190226T123330_20190226T123340_0001	Ice Range Averaging Status	records. The Ice Range Averaging Status Flag has been set for one or more
CS OFFL SIR IOPM 2 20190226T131053 20190226T132433 C001	Ocean Range Averaging Status	records. The Ocean Range Averaging Status Flag has been set for one or more
CS_OFFL_SIR_IOFM_2_201902261131053_201902261132435_C001 CS_OFFL_SIR_IOFM_2_201902261132621_201902261133223_C001	Ocean Range Averaging Status Ocean Range Averaging Status	records. The Ocean Range Averaging Status Flag has been set for one or more
CS_OFFL_SIR_IOFM_2_20190226T140320_20190226T143704_C001	Ocean Range Averaging Status Ocean Range Averaging Status	records. The Ocean Range Averaging Status Flag has been set for one or more
CS_OFFL_SIR_IOFM_2_201902261140320_201902261143704_C001 CS_OFFL_SIR_IOPM_2_20190226T143911_20190226T144413_C001	Ice Range Averaging Status	records. The Ice Range Averaging Status Flag has been set for one or more
		records. The Ice Range Averaging Status Flag has been set for one or more
CS_OFFL_SIR_IOPM_2_20190226T144434_20190226T144743_C001	Ice Range Averaging Status	records. The Ocean Range Averaging Status Flag has been set for one or more
CS_OFFL_SIR_IOPM_2_20190226T145513_20190226T152616_C001	Ocean Range Averaging Status	records. The Ice Range Averaging Status Flag has been set for one or more
CS_OFFL_SIR_IOPM_2_20190226T152745_20190226T152925_C001	Ice Range Averaging Status	records. The Ocean Range Averaging Status Flag has been set for one or more
CS_OFFL_SIR_IOPM_2_20190226T154542_20190226T155353_C001	Ocean Range Averaging Status	records. The Ocean Range Averaging Status Flag has been set for one or more
CS_OFFL_SIR_IOPM_2_20190226T155657_20190226T161622_C001	Ocean Range Averaging Status	records. The Ice Range Averaging Status Flag has been set for one or more
CS_OFFL_SIR_IOPM_2_20190226T161802_20190226T162311_C001	Ice Range Averaging Status	records. The Ice Range Averaging Status Flag has been set for one or more
CS_OFFL_SIR_IOPM_2_20190226T162348_20190226T162518_C001	Ice Range Averaging Status	records. The Ocean Range Averaging Status Flag has been set for one or more
CS_OFFL_SIR_IOPM_2_20190226T163258_20190226T164255_C001	Ocean Range Averaging Status	records.

CS_OFFL_SIR_IOPM_2_20190226T164907_20190226T170034_C001	Ocean Range Averaging Status	The Ocean Range Averaging Status Flag has been set for one or more records.
CS_OFFL_SIR_IOPM_2_20190226T172822_20190226T173854_C001	Ocean Range Averaging Status	The Ocean Range Averaging Status Flag has been set for one or more records.
CS_OFFL_SIR_IOPM_2_20190226T174033_20190226T175518_C001	Ocean Range Averaging Status	The Ocean Range Averaging Status Flag has been set for one or more records.
CS_OFFL_SIR_IOPM_2_20190226T175721_20190226T180222_C001	Ice Range Averaging Status	The Ice Range Averaging Status Flag has been set for one or more records.
CS_OFFL_SIR_IOPM_2_20190226T180302_20190226T180404_C001	Ice Range Averaging Status	The Ice Range Averaging Status Flag has been set for one or more records.
CS_OFFL_SIR_IOPM_2_20190226T181421_20190226T182537_C001	Ocean Range Averaging Status	The Ocean Range Averaging Status Flag has been set for one or more records.
CS_OFFL_SIR_IOPM_2_20190226T182649_20190226T183244_C001	Ocean Range Averaging Status	The Ocean Range Averaging Status Flag has been set for one or more records.
CS_OFFL_SIR_IOPM_2_20190226T183528_20190226T184226_C001	Ocean Range Averaging Status	The Ocean Range Averaging Status Flag has been set for one or more records.
CS_OFFL_SIR_IOPM_2_20190226T191132_20190226T193454_C001	Ocean Range Averaging Status	The Ocean Range Averaging Status Flag has been set for one or more records.
CS_OFFL_SIR_IOPM_2_20190226T193759_20190226T194138_C001	Ice Range Averaging Status	The Ice Range Averaging Status Flag has been set for one or more records.
CS_OFFL_SIR_IOPM_2_20190226T194744_20190226T201640_C001	Ocean Range Averaging Status	The Ocean Range Averaging Status Flag has been set for one or more records.
CS_OFFL_SIR_IOPM_2_20190226T204756_20190226T211405_C001	Ocean Range Averaging Status	The Ocean Range Averaging Status Flag has been set for one or more records.
CS_OFFL_SIR_IOPM_2_20190226T211541_20190226T212052_C001	Ice Range Averaging Status	The Ice Range Averaging Status Flag has been set for one or more records.
CS_OFFL_SIR_IOPM_2_20190226T212059_20190226T212427_C001	Ice Range Averaging Status	The Ice Range Averaging Status Flag has been set for one or more records.
CS_OFFL_SIR_IOPM_2_20190226T212720_20190226T213856_C001	Ocean Range Averaging Status	The Ocean Range Averaging Status Flag has been set for one or more records.
CS_OFFL_SIR_IOPM_2_20190226T214434_20190226T220127_C001	Ocean Range Averaging Status	The Ocean Range Averaging Status Flag has been set for one or more records.
CS_OFFL_SIR_IOPM_2_20190226T222420_20190226T223110_C001	Ocean Range Averaging Status	The Ocean Range Averaging Status Flag has been set for one or more records.
CS_OFFL_SIR_IOPM_2_20190226T224730_20190226T225356_C001	Ocean Range Averaging Status	The Ocean Range Averaging Status Flag has been set for one or more records.
CS_OFFL_SIR_IOPM_2_20190226T225540_20190226T230125_C001	Ice Range Averaging Status	The Ice Range Averaging Status Flag has been set for one or more records.
CS_OFFL_SIR_IOPM_2_20190226T230149_20190226T230327_C001	Ice Range Averaging Status	The Ice Range Averaging Status Flag has been set for one or more records.
CS_OFFL_SIR_IOPM_2_20190226T230643_20190226T234025_C001	Ocean Range Averaging Status	The Ocean Range Averaging Status Flag has been set for one or more records.
CS_OFFL_SIR_IOPN_2_20190226T054007_20190226T054116_C001	Ice Range Averaging Status	The Ice Range Averaging Status Flag has been set for one or more records.
CS_OFFL_SIR_IOPN_2_20190226T094355_20190226T094605_C001	Ice Range Averaging Status	The Ice Range Averaging Status Flag has been set for one or more records.
CS_OFFL_SIR_IOPN_2_20190226T175534_20190226T175721_C001	Ice Range Averaging Status	The Ice Range Averaging Status Flag has been set for one or more records.
CS_OFFL_SIR_IOPN_2_20190226T181244_20190226T181421_C001	Ocean Range Averaging Status	The Ocean Range Averaging Status Flag has been set for one or more records.
CS_OFFL_SIR_IOPN_2_20190226T183245_20190226T183406_C001	Ocean Range Averaging Status	The Ocean Range Averaging Status Flag has been set for one or more records.
CS_OFFL_SIR_IOPR_2_20190226T013426_20190226T013636_C001	Ocean Range Averaging Status	The Ocean Range Averaging Status Flag has been set for one or more records.
CS_OFFL_SIR_IOPR_2_20190226T113154_20190226T113211_C001	Ocean Range Averaging Status	The Ocean Range Averaging Status Flag has been set for one or more records.
CS_OFFL_SIR_IOPR_2_20190226T122354_20190226T122441_C001	Ocean Range Averaging Status	The Ocean Range Averaging Status Flag has been set for one or more records.
CS_OFFL_SIR_IOPR_2_20190226T171117_20190226T171404_C001	Ocean Range Averaging Status	The Ocean Range Averaging Status Flag has been set for one or more records.
CS_OFFL_SIR_IOPR_2_20190226T213856_20190226T213911_C001	Ocean Range Averaging Status	The Ocean Range Averaging Status Flag has been set for one or more records.

5.7 L2 SWH and Backscatter Measurement Check

CryoSat L2 data includes a SWH Averaging Status flag and an Ocean and Ice Backscatter Averaging Status flag for each measurement record. The bit value of this flag indicates any problems when set.

Currently, there are three common status flags raised in the Level 2 products which are expected due to surface type. All common flags are summarised in the list below, followed by a table highlighting any additional issues which may arise from this test.

SWH Averaging Status Flag: This flag is currently set for products over land and sea ice, but this is to be expected.

Ocean Backscatter Averaging Status Flag: This flag is currently set for products over land and sea ice, but this is to be expected.

Ice Backscatter Averaging Status Flag: This flag is currently set for products over land, but this is to be expected.

Number of products with errors:

Product	Test Failed	Description
CS_OFFL_SIR_IOPM_2_20190225T235738_20190226T002009_C001	SWH Averaging Status, Ocean Backscatter Averaging Status	The SWH and Ocean Averaging Status Flags have been set for one or more records.
CS_OFFL_SIR_IOPM_2_20190226T002255_20190226T003146_C001	SWH Averaging Status, Ocean Backscatter Averaging Status	The SWH and Ocean Averaging Status Flags have been set for one or more records.
CS_OFFL_SIR_IOPM_2_20190226T004443_20190226T004757_C001	SWH Averaging Status, Ocean Backscatter Averaging Status	The SWH and Ocean Averaging Status Flags have been set for one or more records.
CS_OFFL_SIR_IOPM_2_20190226T010408_20190226T012357_C001	SWH Averaging Status, Ocean Backscatter Averaging Status	The SWH and Ocean Averaging Status Flags have been set for one or more records.
CS_OFFL_SIR_IOPM_2_20190226T012607_20190226T013102_C001	Ice Backscatter Averaging Status	The Ice Backscatter Averaging Status Flag has been set for one or more records.
CS_OFFL_SIR_IOPM_2_20190226T013636_20190226T020940_C001	SWH Averaging Status, Ocean Backscatter Averaging Status	The SWH and Ocean Averaging Status Flags have been set for one or more records.
CS_OFFL_SIR_IOPM_2_20190226T023308_20190226T025839_C001	SWH Averaging Status, Ocean Backscatter Averaging Status	The SWH and Ocean Averaging Status Flags have been set for one or more records.
CS_OFFL_SIR_IOPM_2_20190226T030814_20190226T031007_C001	Ice Backscatter Averaging Status	The Ice Backscatter Averaging Status Flag has been set for one or more records.
CS_OFFL_SIR_IOPM_2_20190226T031645_20190226T032417_C001	SWH Averaging Status, Ocean Backscatter Averaging Status	The SWH and Ocean Averaging Status Flags have been set for one or more records.
CS_OFFL_SIR_IOPM_2_20190226T032420_20190226T033232_C001	SWH Averaging Status, Ocean Backscatter Averaging Status	The SWH and Ocean Averaging Status Flags have been set for one or more records.
CS_OFFL_SIR_IOPM_2_20190226T033302_20190226T033428_C001	SWH Averaging Status, Ocean Backscatter Averaging Status	The SWH and Ocean Averaging Status Flags have been set for one or more records.
CS_OFFL_SIR_IOPM_2_20190226T033909_20190226T034700_C001	SWH Averaging Status, Ocean Backscatter Averaging Status	The SWH and Ocean Averaging Status Flags have been set for one or more records.

CS_OFFL_SIR_IOPM_2_20190226T040208_20190226T040509_C001	Ice Backscatter Averaging Status	The Ice Backscatter Averaging Status Flag has been set for one or more records.
CS_OFFL_SIR_IOPM_2_20190226T040720_20190226T042309_C001	SWH Averaging Status, Ocean Backscatter Averaging Status	The SWH and Ocean Averaging Status Flags have been set for one or more records.
CS_OFFL_SIR_IOPM_2_20190226T042523_20190226T044015_C001	SWH Averaging Status, Ocean Backscatter Averaging Status	The SWH and Ocean Averaging Status Flags have been set for one or more records.
CS_OFFL_SIR_IOPM_2_20190226T044706_20190226T044919_C001	Ice Backscatter Averaging Status	The Ice Backscatter Averaging Status Flag has been set for one or more records.
CS_OFFL_SIR_IOPM_2_20190226T045556_20190226T051057_C001	SWH Averaging Status, Ocean Backscatter Averaging Status	The SWH and Ocean Averaging Status Flags have been set for one or more records.
CS_OFFL_SIR_IOPM_2_20190226T051236_20190226T052857_C001	SWH Averaging Status, Ocean Backscatter Averaging Status	The SWH and Ocean Averaging Status Flags have been set for one or more records.
CS_OFFL_SIR_IOPM_2_20190226T055039_20190226T060225_C001	SWH Averaging Status, Ocean Backscatter Averaging Status	The SWH and Ocean Averaging Status Flags have been set for one or more records.
CS_OFFL_SIR_IOPM_2_20190226T060710_20190226T062223_C001	SWH Averaging Status, Ocean Backscatter Averaging Status	The SWH and Ocean Averaging Status Flags have been set for one or more records.
CS_OFFL_SIR_IOPM_2_20190226T062457_20190226T063323_C001	Ice Backscatter Averaging Status	The Ice Backscatter Averaging Status Flag has been set for one or more records.
CS_OFFL_SIR_IOPM_2_20190226T063532_20190226T065824_C001	SWH Averaging Status, Ocean Backscatter Averaging Status	The SWH and Ocean Averaging Status Flags have been set for one or more records.
CS_OFFL_SIR_IOPM_2_20190226T073713_20190226T080136_C001	SWH Averaging Status, Ocean Backscatter Averaging Status	The SWH and Ocean Averaging Status Flags have been set for one or more records.
CS_OFFL_SIR_IOPM_2_20190226T080646_20190226T081136_C001	Ice Backscatter Averaging Status	The Ice Backscatter Averaging Status Flag has been set for one or more records.
CS_OFFL_SIR_IOPM_2_20190226T081415_20190226T084028_C001	SWH Averaging Status, Ocean Backscatter Averaging Status	The SWH and Ocean Averaging Status Flags have been set for one or more records.
CS_OFFL_SIR_IOPM_2_20190226T091309_20190226T092304_C001	SWH Averaging Status, Ocean Backscatter Averaging Status	The SWH and Ocean Averaging Status Flags have been set for one or more records.
CS_OFFL_SIR_IOPM_2_20190226T092843_20190226T094045_C001	SWH Averaging Status, Ocean Backscatter Averaging Status	The SWH and Ocean Averaging Status Flags have been set for one or more records.
CS_OFFL_SIR_IOPM_2_20190226T094605_20190226T095203_C001	Ice Backscatter Averaging Status	The Ice Backscatter Averaging Status Flag has been set for one or more records.
CS_OFFL_SIR_IOPM_2_20190226T095332_20190226T102210_C001	SWH Averaging Status, Ocean Backscatter Averaging Status	The SWH and Ocean Averaging Status Flags have been set for one or more records.
CS_OFFL_SIR_IOPM_2_20190226T104449_20190226T111918_C001	SWH Averaging Status, Ocean	The SWH and Ocean Averaging Status Flags have been set for one or
CS_OFFL_SIR_IOPM_2_20190226T112513_20190226T113034_C001	Backscatter Averaging Status Ice Backscatter Averaging Status	more records. The Ice Backscatter Averaging Status Flag has been set for one or more
CS_OFFL_SIR_IOPM_2_20190226T113211_20190226T113617_C001	SWH Averaging Status, Ocean	records. The SWH and Ocean Averaging Status Flags have been set for one or
CS_OFFL_SIR_IOPM_2_20190226T120820_20190226T121100_C001	Backscatter Averaging Status SWH Averaging Status, Ocean	more records. The SWH and Ocean Averaging Status Flags have been set for one or
CS_OFFL_SIR_IOPM_2_20190226T122441_20190226T123313_C001	Backscatter Averaging Status SWH Averaging Status, Ocean	more records. The SWH and Ocean Averaging Status Flags have been set for one or
CS_OFFL_SIR_IOPM_2_20190226T123558_20190226T125846_C001	Backscatter Averaging Status SWH Averaging Status, Ocean	more records. The SWH and Ocean Averaging Status Flags have been set for one or
CS_OFFL_SIR_IOPM_2_20190226T130404_20190226T130515_C001	Backscatter Averaging Status Ice Backscatter Averaging Status	more records. The Ice Backscatter Averaging Status Flag has been set for one or more
CS OFFL SIR IOPM 2 20190226T130521 20190226T130928 C001	Ice Backscatter Averaging Status	records. The Ice Backscatter Averaging Status Flag has been set for one or more
CS_OFFL_SIR_IOPM_2_20190226T131053_20190226T132433_C001	SWH Averaging Status, Ocean	records. The SWH and Ocean Averaging Status Flags have been set for one or
CS_OFFL_SIR_IOPM_2_20190226T132621_20190226T133223_C001	Backscatter Averaging Status SWH Averaging Status, Ocean	more records. The SWH and Ocean Averaging Status Flags have been set for one or
CS_OFFL_SIR_IOPM_2_20190226T140320_20190226T143704_C001	Backscatter Averaging Status SWH Averaging Status, Ocean	more records. The SWH and Ocean Averaging Status Flags have been set for one or
CS_OFFL_SIR_IOPM_2_20190226T143911_20190226T144413_C001	Backscatter Averaging Status Ice Backscatter Averaging Status	more records. The Ice Backscatter Averaging Status Flag has been set for one or more
CS OFFL SIR IOPM 2 20190226T144434 20190226T144743 C001	Ice Backscatter Averaging Status	records. The Ice Backscatter Averaging Status Flag has been set for one or more
CS_OFFL_SIR_IOPM_2_20190226T145513_20190226T152616_C001	SWH Averaging Status, Ocean	records. The SWH and Ocean Averaging Status Flags have been set for one or
CS_OFFL_SIR_IOFM_2_201902261149313_201902261152010_C001 CS_OFFL_SIR_IOFM_2_201902261152745_201902261152925_C001	Backscatter Averaging Status Ice Backscatter Averaging Status	more records. The Ice Backscatter Averaging Status Flag has been set for one or more
	SWH Averaging Status, Ocean	records. The SWH and Ocean Averaging Status Flags have been set for one or
CS_OFFL_SIR_IOPM_2_20190226T155657_20190226T161622_C001 CS_OFFL_SIR_IOPM_2_20190226T161802_20190226T162311_C001	Backscatter Averaging Status	more records. The Ice Backscatter Averaging Status Flag has been set for one or more
	Ice Backscatter Averaging Status	records. The Ice Backscatter Averaging Status Flag has been set for one or more
CS_OFFL_SIR_IOPM_2_20190226T162348_20190226T162518_C001	Ice Backscatter Averaging Status SWH Averaging Status, Ocean	records. The SWH and Ocean Averaging Status Flags have been set for one or
CS_OFFL_SIR_IOPM_2_20190226T163258_20190226T164255_C001	Backscatter Averaging Status SWH Averaging Status, Ocean	more records. The SWH and Ocean Averaging Status Flags have been set for one or
CS_OFFL_SIR_IOPM_2_20190226T164907_20190226T170034_C001	Backscatter Averaging Status SWH Averaging Status, Ocean	more records. The SWH and Ocean Averaging Status Flags have been set for one or
CS_OFFL_SIR_IOPM_2_20190226T172822_20190226T173854_C001	Backscatter Averaging Status SWH Averaging Status, Ocean	more records. The SWH and Ocean Averaging Status Flags have been set for one or
CS_OFFL_SIR_IOPM_2_20190226T174033_20190226T175518_C001	Backscatter Averaging Status	more records. The Ice Backscatter Averaging Status Flag has been set for one or more
CS_OFFL_SIR_IOPM_2_20190226T175721_20190226T180222_C001	Ice Backscatter Averaging Status	records. The loe Backscatter Averaging Status Flag has been set for one or more
CS_OFFL_SIR_IOPM_2_20190226T180302_20190226T180404_C001	Ice Backscatter Averaging Status SWH Averaging Status, Ocean	records. The SWH and Ocean Averaging Status Flags have been set for one or
CS_OFFL_SIR_IOPM_2_20190226T181421_20190226T182537_C001	Backscatter Averaging Status SWH Averaging Status, Ocean	more records. The SWH and Ocean Averaging Status Flags have been set to one or
CS_OFFL_SIR_IOPM_2_20190226T191132_20190226T193454_C001	Backscatter Averaging Status	more records.
CS_OFFL_SIR_IOPM_2_20190226T193759_20190226T194138_C001	Ice Backscatter Averaging Status	The Ice Backscatter Averaging Status Flag has been set for one or more records.
CS_OFFL_SIR_IOPM_2_20190226T194744_20190226T201640_C001	SWH Averaging Status, Ocean Backscatter Averaging Status	The SWH and Ocean Averaging Status Flags have been set for one or more records.
CS_OFFL_SIR_IOPM_2_20190226T204756_20190226T211405_C001	SWH Averaging Status, Ocean Backscatter Averaging Status	The SWH and Ocean Averaging Status Flags have been set for one or more records.
CS_OFFL_SIR_IOPM_2_20190226T211541_20190226T212052_C001	Ice Backscatter Averaging Status	The Ice Backscatter Averaging Status Flag has been set for one or more records.
CS_OFFL_SIR_IOPM_2_20190226T212059_20190226T212427_C001	Ice Backscatter Averaging Status	The Ice Backscatter Averaging Status Flag has been set for one or more records.
CS_OFFL_SIR_IOPM_2_20190226T212720_20190226T213856_C001	SWH Averaging Status, Ocean Backscatter Averaging Status	The SWH and Ocean Averaging Status Flags have been set for one or more records.
CS_OFFL_SIR_IOPM_2_20190226T214434_20190226T220127_C001	SWH Averaging Status, Ocean Backscatter Averaging Status	The SWH and Ocean Averaging Status Flags have been set for one or more records.
CS_OFFL_SIR_IOPM_2_20190226T222420_20190226T223110_C001	SWH Averaging Status, Ocean Backscatter Averaging Status	The SWH and Ocean Averaging Status Flags have been set for one or more records.

CS_OFFL_SIR_IOPM_2_20190226T224730_20190226T225356_C001	SWH Averaging Status, Ocean Backscatter Averaging Status	The SWH and Ocean Averaging Status Flags have been set for one or more records.
CS_OFFL_SIR_IOPM_2_20190226T225540_20190226T230125_C001	Ice Backscatter Averaging Status	The Ice Backscatter Averaging Status Flag has been set for one or more records.
CS_OFFL_SIR_IOPM_2_20190226T230149_20190226T230327_C001	Ice Backscatter Averaging Status	The Ice Backscatter Averaging Status Flag has been set for one or more records.
CS_OFFL_SIR_IOPM_2_20190226T230643_20190226T234025_C001	SWH Averaging Status, Ocean Backscatter Averaging Status	The SWH and Ocean Averaging Status Flags have been set for one or more records.
CS_OFFL_SIR_IOPN_2_20190226T054007_20190226T054116_C001	Ice Backscatter Averaging Status	The Ice Backscatter Averaging Status Flag has been set for one or more records.
CS_OFFL_SIR_IOPN_2_20190226T094355_20190226T094605_C001	Ice Backscatter Averaging Status	The Ice Backscatter Averaging Status Flag has been set for one or more records.
CS_OFFL_SIR_IOPN_2_20190226T175534_20190226T175721_C001	Ice Backscatter Averaging Status	The Ice Backscatter Averaging Status Flag has been set for one or more records.
CS_OFFL_SIR_IOPN_2_20190226T181244_20190226T181421_C001	SWH Averaging Status, Ocean Backscatter Averaging Status	The SWH and Ocean Averaging Status Flags have been set for one or more records.
CS_OFFL_SIR_IOPN_2_20190226T183245_20190226T183406_C001	SWH Averaging Status, Ocean Backscatter Averaging Status	The SWH and Ocean Averaging Status Flags have been set for one or more records.
CS_OFFL_SIR_IOPR_2_20190226T013426_20190226T013636_C001	SWH Averaging Status, Ocean Backscatter Averaging Status	The SWH and Ocean Averaging Status Flags have been set for one or more records.
CS_OFFL_SIR_IOPR_2_20190226T113154_20190226T113211_C001	SWH Averaging Status, Ocean Backscatter Averaging Status	The SWH and Ocean Averaging Status Flags have been set for one or more records.
CS_OFFL_SIR_IOPR_2_20190226T122354_20190226T122441_C001	SWH Averaging Status, Ocean Backscatter Averaging Status	The SWH and Ocean Averaging Status Flags have been set for one or more records.
CS_OFFL_SIR_IOPR_2_20190226T171117_20190226T171404_C001	SWH Averaging Status, Ocean Backscatter Averaging Status	The SWH and Ocean Averaging Status Flags have been set for one or more records.
CS_OFFL_SIR_IOPR_2_20190226T213856_20190226T213911_C001	SWH Averaging Status, Ocean Backscatter Averaging Status	The SWH and Ocean Averaging Status Flags have been set for one or more records.

5.8 L2 Ocean Retracking Quality Check

CryoSat L2 data includes an ocean retracking quality flag for each 20-Hz measurement record. The bit value of this flag indicates any problems when set.

Ocean Retracking Quality Flag: This flag is currently set for products over land and sea ice, but this is to be expected. The number of products with this error flag set is given below.

Number of products with errors:

6. IOP L2 Pole-to-Pole Data Quality Check

6.1 P2P Product Format Check

Each product, retrieved and unpacked from the science server, is checked to ensure it consists of both an XML header file (.HDR) and a NetCDF product file (.nc).

Number of products with errors:

6.2 P2P Product Header Analysis

For all products, a series of pre-defined checks are performed on the MPH and SPH in order to identify any inconsistencies and/or errors raised by the ground-segment processing chain.

Number of products with errors:

69

6.3 P2P Auxiliary Data File Usage Check

Each product is checked for missing Data Set Descriptors with respect to a pre-determined baseline and also to check the validity of Auxiliary Data Files is correct.

Number of products with errors:

6.4 P2P Auxiliary Correction Error Check

For all products, the auxiliary corrections within the Geophysical Group are checked for the default error value (32767). 0

Number of products with errors:

6.5 P2P Measurement Confidence Data Check

CryoSat P2P data includes a measurement confidence flag for each 20-Hz measurement record. The bit value of this flag indicates any problems when set.

Number of products with errors:

6.6 P2P Range Measurement Check

CryoSat P2P data includes an Ocean and Ice Range Averaging Status flag for each measurement record. The bit value of this flag indicates any problems when set.

Currently, there are two common status flags raised in the P2P products which are expected due to surface type. All common flags are summarised in the list below, followed by a table highlighting any additional issues which may arise from this test.

Ocean Range Averaging Status Flag: This flag is currently set for products over land and sea ice, but this is to be expected.

Ice Range Averaging Status Flag: This flag is currently set for products over land, but this is to be expected.

Product	Test Failed	Description
CS_OFFL_SIR_IOP_220190225T235110_20190226T004045_C002	Ocean Range Averaging Status	The Ocean Range Averaging Status Flag has been set for one or more records.
CS_OFFL_SIR_IOP_220190226T004045_20190226T013024_C001	Ocean Range Averaging Status	The Ocean Range Averaging Status Flag has been set for one or more records.
CS_OFFL_SIR_IOP_220190226T013024_20190226T021958_C001	Ocean Range Averaging Status	The Ocean Range Averaging Status Flag has been set for one or more records.
CS_OFFL_SIR_IOP_220190226T021958_20190226T030937_C001	Ocean Range Averaging Status	The Ocean Range Averaging Status Flag has been set for one or more records.
CS_OFFL_SIR_IOP_220190226T030937_20190226T035912_C001	Ocean Range Averaging Status, Ice Range Averaging Status	The Ocean and Ice Range Averaging Status Flags have been set for one or more records.
CS_OFFL_SIR_IOP_220190226T035912_20190226T044851_C001	Ocean Range Averaging Status, Ice Range Averaging Status	The Ocean and Ice Range Averaging Status Flags have been set for one or more records.
CS_OFFL_SIR_IOP_220190226T044851_20190226T053825_C001	Ocean Range Averaging Status, Ice Range Averaging Status	The Ocean and Ice Range Averaging Status Flags have been set for one or more records.
CS_OFFL_SIR_IOP_220190226T053825_20190226T062804_C001	Ocean Range Averaging Status, Ice Range Averaging Status	The Ocean and Ice Range Averaging Status Flags have been set for one or more records.
CS_OFFL_SIR_IOP_220190226T062804_20190226T071739_C001	Ocean Range Averaging Status, Ice Range Averaging Status	The Ocean and Ice Range Averaging Status Flags have been set for one or more records.
CS_OFFL_SIR_IOP_220190226T071739_20190226T080718_C001	Ocean Range Averaging Status	The Ocean Range Averaging Status Flag has been set for one or more records.
CS_OFFL_SIR_IOP_2_20190226T080718_20190226T085652_C001	Ocean Range Averaging Status, Ice Range Averaging Status	The Ocean and Ice Range Averaging Status Flags have been set for one or more records.

CS_OFFL_SIR_IOP_220190226T085652_20190226T094632_C001	Ocean Range Averaging Status	The Ocean Range Averaging Status Flag has been set for one or more records.
CS_OFFL_SIR_IOP_220190226T094632_20190226T103606_C001	Ocean Range Averaging Status, Ice Range Averaging Status	The Ocean and Ice Range Averaging Status Flags have been set for one or more records.
CS_OFFL_SIR_IOP_220190226T103606_20190226T112545_C001	Ocean Range Averaging Status	The Ocean Range Averaging Status Flag has been set for one or more records.
CS_OFFL_SIR_IOP_220190226T112545_20190226T121520_C001	Ocean Range Averaging Status, Ice Range Averaging Status	The Ocean and Ice Range Averaging Status Flags have been set for one or more records.
CS_OFFL_SIR_IOP_220190226T121520_20190226T130459_C001	Ocean Range Averaging Status	The Ocean Range Averaging Status Flag has been set for one or more records.
CS_OFFL_SIR_IOP_220190226T130459_20190226T135433_C001	Ocean Range Averaging Status, Ice Range Averaging Status	The Ocean and Ice Range Averaging Status Flags have been set for one or more records.
CS_OFFL_SIR_IOP_220190226T135433_20190226T144412_C001	Ocean Range Averaging Status, Ice Range Averaging Status	The Ocean and Ice Range Averaging Status Flags have been set for one or more records.
CS_OFFL_SIR_IOP_220190226T144412_20190226T153347_C001	Ocean Range Averaging Status, Ice Range Averaging Status	The Ocean and Ice Range Averaging Status Flags have been set for one or more records.
CS_OFFL_SIR_IOP_220190226T153347_20190226T162326_C001	Ocean Range Averaging Status, Ice Range Averaging Status	The Ocean and Ice Range Averaging Status Flags have been set for one or more records.
CS_OFFL_SIR_IOP_220190226T162326_20190226T171300_C001	Ocean Range Averaging Status	The Ocean Range Averaging Status Flag has been set for one or more records.
CS_OFFL_SIR_IOP_220190226T171300_20190226T180239_C001	Ocean Range Averaging Status, Ice Range Averaging Status	The Ocean and Ice Range Averaging Status Flags have been set for one or more records.
CS_OFFL_SIR_IOP_220190226T180239_20190226T185214_C001	Ocean Range Averaging Status	The Ocean Range Averaging Status Flag has been set for one or more records.
CS_OFFL_SIR_IOP_220190226T185214_20190226T194153_C001	Ocean Range Averaging Status, Ice Range Averaging Status	The Ocean and Ice Range Averaging Status Flags have been set for one or more records.
CS_OFFL_SIR_IOP_220190226T194153_20190226T203128_C001	Ocean Range Averaging Status, Ice Range Averaging Status	The Ocean and Ice Range Averaging Status Flags have been set for one or more records.
CS_OFFL_SIR_IOP_220190226T203128_20190226T212107_C001	Ocean Range Averaging Status	The Ocean Range Averaging Status Flag has been set for one or more records.
CS_OFFL_SIR_IOP_220190226T212107_20190226T221041_C001	Ocean Range Averaging Status	The Ocean Range Averaging Status Flag has been set for one or more records.
CS_OFFL_SIR_IOP_220190226T221041_20190226T230020_C001	Ocean Range Averaging Status, Ice Range Averaging Status	The Ocean and Ice Range Averaging Status Flags have been set for one or more records.
CS_OFFL_SIR_IOP_220190226T230020_20190226T234955_C001	Ocean Range Averaging Status	The Ocean Range Averaging Status Flag has been set for one or more records.

6.7 P2P SWH and Backscatter Measurement Check

CryoSat P2P data includes a SWH Averaging Status flag and an Ocean and Ice Backscatter Averaging Status flag for each measurement record. The bit value of this flag indicates any problems when set.

Currently, there are three common status flags raised in the P2P products which are expected due to surface type. All common flags are summarised in the list below, followed by a table highlighting any additional issues which may arise from this test.

SWH Averaging Status Flag: This flag is currently set for products over land and sea ice, but this is to be expected.

Ocean Backscatter Averaging Status Flag: This flag is currently set for products over land and sea ice, but this is to be expected.

Ice Backscatter Averaging Status Flag: This flag is currently set for products over land, but this is to be expected.

Number of products with errors:

Product	Test Failed	Description
CS_OFFL_SIR_IOP_220190225T235110_20190226T004045_C002	SWH Averaging Status, Ocean Backscatter Averaging Status	The SWH and Ocean Averaging Status Flags have been set for one or more records.
CS_OFFL_SIR_IOP_220190226T004045_20190226T013024_C001	SWH Averaging Status, Ocean Backscatter Averaging Status	The SWH and Ocean Averaging Status Flags have been set for one or more records.
CS_OFFL_SIR_IOP_220190226T013024_20190226T021958_C001	SWH Averaging Status, Ocean Backscatter Averaging Status	The SWH and Ocean Averaging Status Flags have been set for one or more records.
CS_OFFL_SIR_IOP_220190226T021958_20190226T030937_C001	SWH Averaging Status, Ocean Backscatter Averaging Status	The SWH and Ocean Averaging Status Flags have been set for one or more records.
CS_OFFL_SIR_IOP_220190226T030937_20190226T035912_C001	SWH Averaging Status, Ocean Backscatter Averaging Status	The SWH and Ocean Averaging Status Flags have been set for one or more records.
CS_OFFL_SIR_IOP_220190226T035912_20190226T044851_C001	SWH Averaging Status, Ocean Backscatter Averaging Status, Ice Backscatter Averaging Status	The SWH, Ocean and Ice Averaging Status Flags have been set for one or more records.
CS_OFFL_SIR_IOP_220190226T044851_20190226T053825_C001	SWH Averaging Status, Ocean Backscatter Averaging Status, Ice Backscatter Averaging Status	The SWH, Ocean and Ice Averaging Status Flags have been set for one or more records.
CS_OFFL_SIR_IOP_220190226T053825_20190226T062804_C001	SWH Averaging Status, Ocean Backscatter Averaging Status	The SWH and Ocean Averaging Status Flags have been set for one or more records.
CS_OFFL_SIR_IOP_220190226T062804_20190226T071739_C001	SWH Averaging Status, Ocean Backscatter Averaging Status, Ice Backscatter Averaging Status	The SWH, Ocean and Ice Averaging Status Flags have been set for one or more records.
CS_OFFL_SIR_IOP_220190226T071739_20190226T080718_C001	SWH Averaging Status, Ocean Backscatter Averaging Status	The SWH and Ocean Averaging Status Flags have been set for one or more records.
CS_OFFL_SIR_IOP_220190226T080718_20190226T085652_C001	SWH Averaging Status, Ocean Backscatter Averaging Status, Ice Backscatter Averaging Status	The SWH, Ocean and Ice Averaging Status Flags have been set for one or more records.
CS_OFFL_SIR_IOP_220190226T085652_20190226T094632_C001	SWH Averaging Status, Ocean Backscatter Averaging Status	The SWH and Ocean Averaging Status Flags have been set for one or more records.
CS_OFFL_SIR_IOP_220190226T094632_20190226T103606_C001	SWH Averaging Status, Ocean Backscatter Averaging Status, Ice Backscatter Averaging Status	The SWH, Ocean and Ice Averaging Status Flags have been set for one or more records.
CS_OFFL_SIR_IOP_220190226T103606_20190226T112545_C001	SWH Averaging Status, Ocean Backscatter Averaging Status, Ice Backscatter Averaging Status	The SWH, Ocean and Ice Averaging Status Flags have been set for one or more records.
CS_OFFL_SIR_IOP_220190226T112545_20190226T121520_C001	SWH Averaging Status, Ocean Backscatter Averaging Status, Ice Backscatter Averaging Status	The SWH, Ocean and Ice Averaging Status Flags have been set for one or more records.
CS_OFFL_SIR_IOP_220190226T121520_20190226T130459_C001	SWH Averaging Status, Ocean Backscatter Averaging Status	The SWH and Ocean Averaging Status Flags have been set for one or more records.
CS_OFFL_SIR_IOP_220190226T130459_20190226T135433_C001	SWH Averaging Status, Ocean Backscatter Averaging Status, Ice Backscatter Averaging Status	The SWH, Ocean and Ice Averaging Status Flags have been set for one or more records.

CS_OFFL_SIR_IOP_220190226T135433_20190226T144412_C001	SWH Averaging Status, Ocean Backscatter Averaging Status, Ice Backscatter Averaging Status	The SWH, Ocean and Ice Averaging Status Flags have been set for one or more records.
CS_OFFL_SIR_IOP_2_20190226T144412_20190226T153347_C001	SWH Averaging Status, Ocean Backscatter Averaging Status, Ice Backscatter Averaging Status	The SWH, Ocean and Ice Averaging Status Flags have been set for one or more records.
CS_OFFL_SIR_IOP_2_20190226T153347_20190226T162326_C001	SWH Averaging Status, Ocean Backscatter Averaging Status, Ice Backscatter Averaging Status	The SWH, Ocean and Ice Averaging Status Flags have been set for one or more records.
CS_OFFL_SIR_IOP_220190226T162326_20190226T171300_C001	SWH Averaging Status, Ocean Backscatter Averaging Status	The SWH and Ocean Averaging Status Flags have been set for one or more records.
CS_OFFL_SIR_IOP_2_20190226T171300_20190226T180239_C001	SWH Averaging Status, Ocean Backscatter Averaging Status, Ice Backscatter Averaging Status	The SWH, Ocean and Ice Averaging Status Flags have been set for one or more records.
CS_OFFL_SIR_IOP_220190226T180239_20190226T185214_C001	SWH Averaging Status, Ocean Backscatter Averaging Status	The SWH and Ocean Averaging Status Flags have been set for one or more records.
CS_OFFL_SIR_IOP_2_20190226T185214_20190226T194153_C001	SWH Averaging Status, Ocean Backscatter Averaging Status, Ice Backscatter Averaging Status	The SWH, Ocean and Ice Averaging Status Flags have been set for one or more records.
CS_OFFL_SIR_IOP_2_20190226T194153_20190226T203128_C001	SWH Averaging Status, Ocean Backscatter Averaging Status, Ice Backscatter Averaging Status	The SWH, Ocean and Ice Averaging Status Flags have been set for one or more records.
CS_OFFL_SIR_IOP_2_20190226T203128_20190226T212107_C001	SWH Averaging Status, Ocean Backscatter Averaging Status, Ice Backscatter Averaging Status	The SWH, Ocean and Ice Averaging Status Flags have been set for one or more records.
CS_OFFL_SIR_IOP_2_20190226T212107_20190226T221041_C001	SWH Averaging Status, Ocean Backscatter Averaging Status	The SWH and Ocean Averaging Status Flags have been set for one or more records.
CS_OFFL_SIR_IOP_2_20190226T221041_20190226T230020_C001	SWH Averaging Status, Ocean Backscatter Averaging Status, Ice Backscatter Averaging Status	The SWH, Ocean and Ice Averaging Status Flags have been set for one or more records.
CS_OFFL_SIR_IOP_2_20190226T230020_20190226T234955_C001	SWH Averaging Status, Ocean Backscatter Averaging Status	The SWH and Ocean Averaging Status Flags have been set for one or more records.

6.8 P2P Ocean Retracking Quality Check

Cryosat P2P data includes an ocean retracking quality flag (field 19) for each 20-Hz measurement record. The bit value of this flag indicates any problems when set.

Ocean Retracking Quality Flag: This flag is currently set for products over land and sea ice, but this is to be expected. The number of products with this error flag set is given below.

Number of products with errors:

	ean Retracking Quality Flag	
00 0551 015 105 0 00400005504045 00400005540004 0004		The Ocean Retracking Quality Flag has been set for one or more records.
CS_OFFL_SIR_IOP_2_20190226T004045_20190226T013024_C001 Oce	ean Retracking Quality Flag	The Ocean Retracking Quality Flag has been set for one or more records.
CS_OFFL_SIR_IOP_2_20190226T013024_20190226T021958_C001 Oce	ean Retracking Quality Flag	The Ocean Retracking Quality Flag has been set for one or more records.
CS_OFFL_SIR_IOP_2_20190226T021958_20190226T030937_C001 Oce	ean Retracking Quality Flag	The Ocean Retracking Quality Flag has been set for one or more records.
CS_OFFL_SIR_IOP_2_20190226T030937_20190226T035912_C001 Oce	ean Retracking Quality Flag	The Ocean Retracking Quality Flag has been set for one or more records.
CS_OFFL_SIR_IOP_2_20190226T035912_20190226T044851_C001 Oce	ean Retracking Quality Flag	The Ocean Retracking Quality Flag has been set for one or more records.
CS_OFFL_SIR_IOP_2_20190226T044851_20190226T053825_C001 Oce	ean Retracking Quality Flag	The Ocean Retracking Quality Flag has been set for one or more records.
CS_OFFL_SIR_IOP_2_20190226T053825_20190226T062804_C001 Oce	ean Retracking Quality Flag	The Ocean Retracking Quality Flag has been set for one or more records.
CS_OFFL_SIR_IOP_2_20190226T071739_20190226T080718_C001 Oce	ean Retracking Quality Flag	The Ocean Retracking Quality Flag has been set for one or more records.
CS_OFFL_SIR_IOP_2_20190226T080718_20190226T085652_C001 Oce	ean Retracking Quality Flag	The Ocean Retracking Quality Flag has been set for one or more records.
CS_OFFL_SIR_IOP_2_20190226T085652_20190226T094632_C001 Oce	ean Retracking Quality Flag	The Ocean Retracking Quality Flag has been set for one or more records.
CS_OFFL_SIR_IOP_220190226T094632_20190226T103606_C001 Oce	ean Retracking Quality Flag	The Ocean Retracking Quality Flag has been set for one or more records.
CS_OFFL_SIR_IOP_220190226T103606_20190226T112545_C001 Oce	ean Retracking Quality Flag	The Ocean Retracking Quality Flag has been set for one or more records.
CS_OFFL_SIR_IOP_2_20190226T112545_20190226T121520_C001 Oce	ean Retracking Quality Flag	The Ocean Retracking Quality Flag has been set for one or more records.
CS_OFFL_SIR_IOP_220190226T121520_20190226T130459_C001 Oce	ean Retracking Quality Flag	The Ocean Retracking Quality Flag has been set for one or more records.
CS_OFFL_SIR_IOP_2_20190226T130459_20190226T135433_C001 Oce	ean Retracking Quality Flag	The Ocean Retracking Quality Flag has been set for one or more records.
CS_OFFL_SIR_IOP_2_20190226T135433_20190226T144412_C001 Oce	ean Retracking Quality Flag	The Ocean Retracking Quality Flag has been set for one or more records.
CS_OFFL_SIR_IOP_220190226T144412_20190226T153347_C001 Oce	ean Retracking Quality Flag	The Ocean Retracking Quality Flag has been set for one or more records.
CS_OFFL_SIR_IOP_220190226T153347_20190226T162326_C001 Oce	ean Retracking Quality Flag	The Ocean Retracking Quality Flag has been set for one or more records.
CS_OFFL_SIR_IOP_2_20190226T162326_20190226T171300_C001 Oce	ean Retracking Quality Flag	The Ocean Retracking Quality Flag has been set for one or more records.
CS_OFFL_SIR_IOP_2_20190226T171300_20190226T180239_C001 Oce	ean Retracking Quality Flag	The Ocean Retracking Quality Flag has been set for one or more records.
CS_OFFL_SIR_IOP_2_20190226T180239_20190226T185214_C001 Oce	ean Retracking Quality Flag	The Ocean Retracking Quality Flag has been set for one or more records.
CS_OFFL_SIR_IOP_2_20190226T185214_20190226T194153_C001 Oce	ean Retracking Quality Flag	The Ocean Retracking Quality Flag has been set for one or more records.
CS_OFFL_SIR_IOP_2_20190226T194153_20190226T203128_C001 Oce	ean Retracking Quality Flag	The Ocean Retracking Quality Flag has been set for one or more records.
CS_OFFL_SIR_IOP_220190226T203128_20190226T212107_C001 Oce	ean Retracking Quality Flag	The Ocean Retracking Quality Flag has been set for one or more records.
CS_OFFL_SIR_IOP_220190226T212107_20190226T221041_C001 Oce	ean Retracking Quality Flag	The Ocean Retracking Quality Flag has been set for one or more records.
CS_OFFL_SIR_IOP_220190226T221041_20190226T230020_C001 Oce	ean Retracking Quality Flag	The Ocean Retracking Quality Flag has been set for one or more records.

CS_OFFL_SIR_IOP_220190226T230020_20190226T234955_C001	Ocean Retracking Quality Flag	The Ocean Retracking Quality Flag has been set for one or more records.
CS_OFFL_SIR_IOP_220190226T234955_20190227T003934_C001	Ocean Retracking Quality Flag	The Ocean Retracking Quality Flag has been set for one or more records.